RADAR METEOROLOGY IN THE TROPICS

Courtney Schumacher

Department of Atmospheric Sciences, Texas A&M University, USA

Keywords: radar, tropics, precipitation, convection, stratiform rain, mesoscale convective systems

Contents

- 1. Introduction
- 2. Radar Background
- 3. Field Campaigns
- 3.1. Hot towers and mesoscale convective systems (MCSs)
- 3.2. Barbados Meteorological Experiment 1968
- 3.3. VIMHEX 1969 and 1972
- 3.4. GATE 1974
- 3.5. COPT 1981
- 3.6. Winter and Summer MONEX 1978-1979
- 3.7. EMEX/AMEX/STEP 1987
- 3.8. ITEX/DUNDEE/MCTEX/TWP-ICE 1988-2006
- 3.9. TOGA COARE 1992-1993
- 3.10. TEPPS 1997
- 3.11. SCSMEX 1998
- 3.12. TRMM-LBA 1999
- 3.13. KWAJEX 1999
- 3.14. EPIC 2001
- 3.15 RICO 2005
- 4. Tropical Cyclones
- 5. Satellite Radars
- 5.1. TRMM Precipitation Radar 1997-present
- 5.2. CloudSat 2006-present
- 6. Conclusion
- Bibliography

Biographical Sketch

Summary

Radar technology has provided an unprecedented view of storm structure in the tropics. Beginning in the late 1960s, radar deployments during field campaigns have highlighted all aspects of tropical convection, including its distribution and vertical structure, how it organizes, and how it interacts with the large-scale circulation via transports of moisture, heat, and momentum.

In addition, radar observations from operational aircraft have provided exceptional details on tropical cyclone structure and evolution. Finally, spaceborne radars have allowed a tropics-wide view of precipitation and clouds.

1. Introduction

Tropical storm systems provide on the order of 1-2 m of rain across the tropics each year. In some locations, annual rainfall exceeds 3 m. This rain is essential to the livelihoods of people that live in the tropics and is also a main driver of the global circulation. Radar provides a good measure of rainfall over large areas (typically a 150 km radius from the radar itself). In addition, radar is a unique tool in that it can observe the internal structure of storms.

Most insight on tropical weather using radars has come from field campaigns. Large field experiments provide the infrastructure necessary for the deployment of radars, whether they are on the ground, on ships, or on aircraft. A few longer-term ground radar datasets exist, but since most of the tropics are ocean there are limited locations to host a long-term ground site. Within the past decade, a precipitation radar and cloud radar have been launched in space, thus providing consistent radar coverage of tropical cloud systems over both land and ocean.

Section 2 provides a brief introduction on radar technology and capabilities. Section 3 highlights radar insights about tropical convection from important field campaigns over the past 40 years, while Section 4 focuses on insights about tropical cyclones using airborne radar. Section 5 discusses satellite-based radar observations of the tropics.

2. Radar Background

Radar is an acronym that stands for "Radio Detection and Ranging". The technology grew from the idea of using pulses of energy for target detection during World War II. After the war, research into the uses of radar for weather studies (i.e., the detection of a volume of precipitation-size particles instead of the detection of individual ships and planes) blossomed.

A radar consists of a transmitter that generates an electromagnetic signal and an antenna to send out the signal and receive echo back from a target. The total received radar power, P, can be expressed as:

$P = Z - 20 \log r - C$

where P is measured in decibels referenced to 1 milliwatt (dBm); Z is the reflectivity factor referenced to 1 mm⁶ m⁻³ (dBZ) and is determined by the number, size, and composition of the target; r is the range of the target from the radar in km; and C is a radar constant measured in decibels (dB) that is dependent on the hardware of the system such as wavelength and beamwidth.

When measuring rain or cloud, a radar receives power from many targets in a sample volume. Assuming all of the scatterers are water, the effective radar reflectivity factor, Z_e , can be expressed as:

$$Z_{\rm e} = \int_{0}^{\infty} N(D) D^6 dD$$

where D is the diameter of the hydrometeor and N is the drop concentration. Note the D^6 dependence, which places a heavier weight on the size rather than the number of hydrometeors.

Precipitation ranges in size from 0.5-6 mm (or even larger for hail); electromagnetic wavelengths of 2-10 cm (or frequencies of 3-15 GHz) are used to detect these size particles. Thus, radars that operate at these wavelengths are often called precipitation or weather radars. The most commonly used weather radar wavelengths are 10 cm (S-band), 5 cm (C-band), and 3 cm (X-band). See Table 1 for a full list of radar bands, wavelengths, and frequencies. More recently, efforts have been made exploring the meteorological uses of mm-wavelength radars (or frequencies of 35-94 GHz). Radars that operate at these wavelengths are called cloud radars because they are more sensitive than precipitation radars and can see cloud-size particles. However, they attenuate in moderate and heavy rain. The most commonly used cloud radar wavelengths are 8.6 mm (K_a-band) and 3.3 mm (W-band). Most of the following discussion will focus on our understanding of tropical meteorology via cm-wavelength radars, but mm-wavelength technology offers a nice complement to precipitation radars when studying tropical cloud systems.

Radar Band	Frequency (f)*	Wavelength $(\lambda)^*$
L	1 – 2 GHz	15 - 30 cm
S	2 – 4 GHz	8 – 15 cm
C	4 – 8 GHz	4 - 8 cm
X	8 – 12 GHz	2.5 - 4 cm
Ku	12 – 18 GHz	1.7 - 2.5 cm
K	18 – 27 GHz	1.2 - 1.7 cm
Ka	27 – 40 GHz	0.75 - 1.2 cm
W	40 – 300 GHz	1 – 7.5 cm
* Note: $\lambda f = c$		

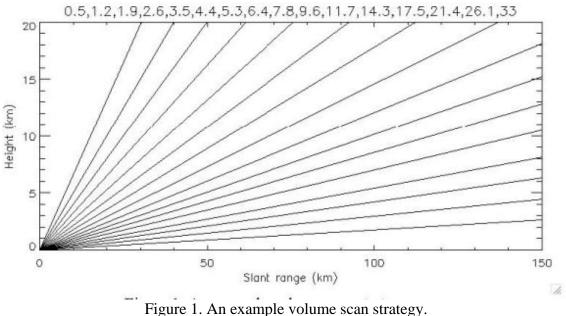
Table 1. Radar Bands (Adapted from Rinehart 2004)

Beyond sensing the power returned from a volume of precipitation or cloud particles, many radars also have the ability to determine the speed and direction of the particles (i.e., Doppler capabilities). Doppler radars measure the speed of a target toward or away from the radar (also called the radial velocity) using a shift of the return frequency. When two Doppler radars view the same region of a storm, dual-Doppler analysis can be done to better constrain horizontal and vertical air motions.

Some radars can send and receive electromagnetic radiation with different orientations (i.e., polarimetric capabilities). This ability allows radars to receive information about the polarization of the scatterers, which can then be used to tell something about a particle's shape, size, and composition. For example, as rain drops grow they become

more oblate such that the horizontal reflectivity $(Z_{\rm HH})$ will be larger than the vertical reflectivity (Z_{VV}) . Small rain drops (< 1 mm in diameter) are spherical and will return equal $Z_{\rm HH}$ and $Z_{\rm VV}$. Hail, which by definition is > 5 mm in diameter and often tumbles when it falls, will also return nearly equal $Z_{\rm HH}$ and $Z_{\rm VV}$ but with a larger magnitude of $Z_{\rm HH}$ because of its large size. Common polarimetric variables are differential reflectivity (ZDR), which is the ratio of $Z_{\rm HH}$ and $Z_{\rm VV}$, and differential propagation phase (K_{DP}) , which is determined based on a phase shift of the radar wave and provides an indication of the liquid water content along the path of the radar beam. Polarization diversity allows improved hydrometeor classification and rain estimation.

Radars typically scan in azimuth and in elevation. A scan in azimuth with a fixed elevation is called a plan position indicator (PPI) and provides a horizontal view of a storm. A scan in elevation with a fixed azimuth is called a range-height indicator (RHI) and provides a vertical view of a storm. Multiple PPIs at different elevations allow the radar to scan the full volume of a storm. A cross-section of a storm at a constant height can be interpolated from the full volume data and is called a constant altitude PPI (CAPPI). Figure 1 shows an example radar scan strategy with 16 tilts ranging from 0.5° to 33° in elevation. The curvature of the earth causes the beams to curve upward relative to the surface. The refractivity of the atmosphere can also affect the slant range of a radar beam. Because the lowest tilt becomes progressively higher in height away from the radar, a data gap occurs near the surface that can be quite pronounced (e.g., the center of a 0.5° beam will be located 2.5 km above the surface 150 km from the radar assuming a standard atmosphere). Thus, a radar can only observe "near-surface" reflectivity.



Reflectivity near the surface is useful in order to calculate surface rainfall. The most

common method to convert reflectivity (Z) to rain rate (R) is to use a Z-R relation. Z-R relations proliferate the literature but Table 2 lists some representative Z-R relations measured during tropical field campaigns. Implicit in this list is the fact that multiple rain rates can be associated with the same reflectivity because of variations in the drop-size distribution. For example 40 dBZ is equal to 23.2 mm h⁻¹ using the GATE Z-R relation, while it equal to 10.9 mm h⁻¹ using the EPIC Z-R relation. Variations in the drop-size distribution (and thus Z-R relation) can be temporal and geographical so it is hard to know if an instantaneous rain rate calculated with a fixed Z-R relation is necessarily correct, but overall accumulations should be reasonable if an appropriate climatological Z-R relation is used. In addition, one must take into account a host of other potential issues that may affect rain rate estimation from near-surface reflectivity (e.g., evaporation, horizontal advection, vertical air motions, attenuation, partial beam filling, and bright band contamination). Despite these issues, radar is an excellent tool with which to measure rain over large spatial domains, as well as to investigate vertical storm structure.

Campaign	Z-R	Reference
GATE	$Z=230R^{1.2}$	Hudlow et al. (1979)
COARE	Convective $Z=139R^{1.43}$	Tokay and Short (1996)
	Stratiform $Z=367R^{1.3}$	
MCTEX	$Z=411R^{1.22}$	Keenan et al. (2000)
TRMM-LBA	$Z=465R^{1.08}$	Carey and Rutledge (2000)
	$Z=238R^{1.43}$	Cifelli et al (2002)
KWAJEX	$Z=175R^{1.5}$	Houze et al. (2004)
EPIC	$Z=218R^{1.6}$	Pereira and Rutledge (2006)
TCs	$Z=300R^{1.35}$	Jorgensen and Willis (1982)
TRMM PR	Convective $Z=147R^{1.55}$	Iguchi et al. (2000)
	Stratiform Z=276R ^{1.49}	

Table 2. Reflectivity-rain rate (*Z*-*R*) relations.

3. Field Campaigns

3.1. Hot towers and mesoscale convective systems (MCSs)

Riehl and Malkus (1958) introduced the idea that undilute cumulonimbus towers (or "hot towers") are necessary to export the net energy gain at the surface in equatorial regions toward higher latitudes. Riehl and Simpson (1979) revisited Riehl and Malkus (1958) and used radar observations to support the concept that the vertical energy transport in cumulonimbus clouds is important in maintaining the tropospheric energy balance. In particular, they used radar observations to help quantify the number of hot towers needed to maintain tropospheric energy balance by overcoming the mid-tropospheric minimum of moist static energy (i.e., 1500-5000 in the equatorial trough zone). In the past 50 years, a large body of research has been focused on the nature of tropical convection and how models capture it. Toward this goal, radar has played an important role in physical process studies and model parameterization and validation.

The tropics are also home to larger, more organized convective systems. These mesoscale convective systems (MCSs) contain both deep convective cells and a more horizontally uniform precipitating anvil cloud (also called the stratiform rain region). Tropical squall lines, which are fast moving MCSs with an arc-shaped leading convective edge, were initially inferred from conventional meteorological observations by Hamilton and Archbold (1945). It wasn't until field campaigns in the late 1960s and early 1970s that tropical squall lines and other types of MCSs were documented using radar. These radar observations laid the foundation for understanding the importance of convective organization in tropical cloud systems. In particular, the mesoscale portion of these storms was shown to have its own kinematic structure and to be significant in terms of rain production. In addition, organized convective systems were shown to be important in the source and transport of heat, moisture, and momentum, which in turn affect the large-scale atmospheric circulation.

The rest of this section will discuss insights gleaned from the use of radar data in tropical field campaign settings. The locations of some of the campaigns to be discussed are shown in Figure 2. Field campaigns associated with tropical cyclone research will be covered in the following section.

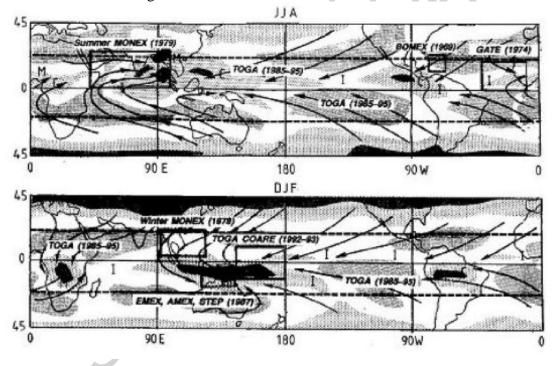


Figure 2. Schematic view of surface circulation of the tropics for the boreal summer (upper panel) and winter (lower panel). Contours show the long term mean long-wave radiation to space (Wm⁻²). Low radiating regions (OLR<220Wm⁻²) are stippled and represent regions of persistence and intense convection. The solid dashed lines indicate the monsoonal and near equatorial flow, respectively. The experimental domains of GATE, Summer MONEX, Winter MONEX, and AMEX/EMEX are shown as enclosed areas. The location of planned TOGA COARE is also indicated. Adapted from Webster and Houze (1991).

3.2. Barbados Meteorological Experiment 1968

Using aircraft radar observations made during the 1968 Barbados Meteorological Experiment, Lopez (1973) analyzed the lifetimes of individual convective cells within about a dozen tropical cloud clusters that occurred in July and August. The ultimate goal of this analysis was to use the radar-observed cloud properties in conjunction with a numerical cloud model to investigate the effects cumulus clouds have on their synoptic environment. The scope on the S-band radar onboard the US Navy's Weather Reconnaissance Squadron Four aircraft was photographed every other scan. From the picture sequences, Lopez (1973) found that the average echo lifetime was 14.5 min, with the distribution skewed toward shorter-lived echoes.

Lopez (1976) revisited the 1968 Barbados Meteorological Experiment radar observations and extended the radar analysis to include echoes besides just isolated convective cells (see Figure 3 for an example composite radar map from 22 July). He also examined echo area and height statistics. Lopez (1976) showed that, like echo duration, echo area is positively skewed; and while small (< 100 km²) echoes are most common, large (> 1000 km²) echoes contribute more to the total rain area and thus accumulation. Echo heights were observed by an APS-45 (3 cm) radar operating in RHI mode. The echo heights were also positively skewed, with an average echo height of 4.9 km. Lopez (1976) generalized his findings to state that the distribution of echo area and height is lognormal and showed the importance of cell merging in determining the observed convective cloud distributions. Lopez (1977) further showed that these lognormal distributions seem to be universal based on radar analysis from other tropical and mid-latitude locations. Lopez (1976) also postulated that the large population of small, short-lived convective clouds are likely important in moistening the environment for the relatively infrequent but larger and longer-lived deep convective cells. These scale interactions remain an area of active research in tropical meteorology.

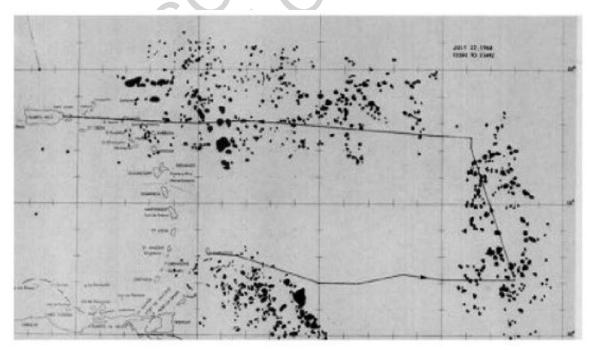


Figure 3. Composite radar map for 22 July 1968. C-scale echoes predominate. Adapted from Lopez (1976).

- -
- -
- -

TO ACCESS ALL THE **79 PAGES** OF THIS CHAPTER, Visit: http://www.eolss.net/Eolss-sampleAllChapter.aspx

Bibliography

Aberson, S. D., M. L. Black, R. A. Black, R. W. Burpee, J. J. Cione, C. W. Landsea, and F. D. Marks Jr., 2006: Thirty years of tropical cyclone research with the NOAA P-3 aircraft. *Bull. Amer. Meteor. Soc.*, DOI:10.1175/BAMS-87-8-1039.

Arkell, R., and M. Hudlow, 1977: *GATE International Meteorological Radar Atlas*. Environmental Data Service, NOAA, 222 pp.

Atlas, D., K. Hardy, R. Wexler, and R. Boucher, 1963: The origin of hurricane spiral bands. *Geofis. Int.*, **3**, 123-132.

Austin P. M., and A. Bemis, 1950: A quantitative study of the bright band in radar precipitation echoes. J. *Meteor.*, **7**, 165–171.

Awaka, J., T. Iguchi, H. Kumagai, and K. Okamoto, 1997: Rain type classification algorithm for TRMM Precipitation Radar. *Proc. of the IEEE 1997 Intl. Geoscience and Remote Sensing Sym.*, Aug. 3-8, Singapore, 1633-1635.

Barnes, G. M., E. J. Zipser, D. Jorgensen, and F. Marks, 1983: Mesoscale and convective structure of a hurricane rainband. *J. Atmos. Sci.*, **40**, 2125-2137.

Barros, A. P., M. Joshi, J. Putkonen, and D. W. Burbank, 2000: A study of the 1999 monsoon rainfall in a mountainous region in central Nepal using TRMM products and rain gauge observations. *Geophys. Res. Lett.*, **27**, PAGES 3683-3686.

Betts, A. K., 1973: Composite mesoscale cumulonimbus budget. J. Atmos. Sci., 30, 597-610.

Betts, A. K., R. W. Grover, and M. W. Moncrieff, 1976: Structure and motion of tropical squall-lines over Venezuela. *Quart, J. Roy. Meteor. Soc.*, **102**, 395-404.

Black, M. L., R. W. Burpee, and F. D. Marks, 1996: Vertical motion characteristics of tropical cyclones determined with airborne Doppler radial velocities. *J. Atmos. Sci.*, **53**, 1887-1909.

Black, P. G., H. V. Senn, and Courtrig.Cl, 1972: Airborne radar observations of eye configuration changes, bright band distribution, and precipitation tilt during 1969 multiple seeding experiments in Hurricane Debbie. *Mon. Wea. Rev.*, **100**, 208-&.

Bretherton, C. S., and Coauthors, 2004: The EPIC 2001 stratocumulus study. *Bull. Amer. Meteor. Soc.*, **85**, 967-+.

Carey, L. D., and S. A. Rutledge, 2000: The relationship between precipitation and lightning in tropical island convection: A C-band polarimetric radar study. *Mon. Wea. Rev.*, **128**, 2687-2710.

Cetrone, J., and R. A. Houze, Jr., 2006: Characteristics of tropical convection over the ocean near Kwajalein. *Mon. Wea. Rev.*, **134**, 834-853.

Cheng, C., and R. A. Houze, Jr., 1979: The distribution of convective and mesoscale precipitation in GATE radar echo patterns. *Mon. Wea. Rev.*, **10**, 1370-1381.

Chong, M., and D. Hauser, 1989: A tropical squall line observed during the COPT 81 Experiment in West Africa. Part II. Water budget. *Mon. Wea. Rev.*, **117**, 728-744.

Chong, M., P. Amayenc, G. Scialom, and J. Testud, 1987: A tropical squall line observed during the

COPT-81 experiment in West Africa. Part I. Kinematic structure inferred from dual-Doppler radar data. *Mon. Wea. Rev.*, **115**, 670-694.

Churchill, D. D., and R. A. Houze, Jr., 1984: Development and structure of winter monsoon cloud clusters on 10 December 1978. J. Atmos. Sci., 41, 933-960.

Cifelli R, Petersen WA, Carey LD, Rutledge SA, Dias MAFD, 2002: Radar observations of the kinematic, microphysical, and precipitation characteristics of two MCSs in TRMM LBA. *J. Geophys. Res.*, **107**, 8077, doi: 10.2001JD000264.

Comstock, J.M., T. P. Ackerman, G. G. Mace, 2002: Ground-based lidar and radar remote sensing of tropical cirrus clouds at Nauru Island: Cloud statistics and radiative impacts. *J. Geophys. Res.*, **107**, 4714, doi: 10.1029/2002JD002203.

Comstock, K. K., C. S. Bretherton, and S. E. Yuter, 2005: Mesoscale variability and drizzle in Southeast Pacific stratocumulus. *J. Atmos. Sci.*, **62**, 3792-3807.

Cruz, L., 1973: Venezuelan rainstorms as seen by radar. J. Appl. Meteor., 12, 119-126.

DeMott, C. A., and S. A. Rutledge, 1998: The vertical structure of TOGA COARE convection. Part II: Modulating influences and implications for diabatic heating. *J. Atmos. Sci.*, **55**, 2748-2762.

Dodge, P., R. W. Burpee, and F. D. Marks, 1999: The kinematic structure of a hurricane with sea level pressure less than 900 mb. *Mon. Wea. Rev.*, **127**, 987-1004.

Fein, J. S., and J. P. Kuettner, 1980: Report on the summer MONEX field phase. Bull. Amer. Meteor. Soc., 61, 461-474.

Frederick, K., and C. Schumacher, 2008: Anvil characteristics as seen by C-POL during the Tropical Warm Pool International Cloud Experiment (TWP-ICE). *Mon. Wea. Rev.*, **136**, 206-222.

Gamache, J. F., and R. A. Houze, 1982: Mesoscale air motions associated with a tropical squall line. *Mon. Wea. Rev.*, **110**, 118-135.

Gamache, J. F., and R. A. Houze, Jr., 1983: Water budget of a mesoscale convective system in the tropics. *J. Atmos. Sci.*, **40**, 1835-1850.

Gamache, J. F., and R. A. Houze, Jr., 1985: Further analysis of the composite wind and thermodynamic structure of the 12 September GATE squall line. *Mon. Wea. Rev.*, **113**, 1241-1259.

Gunn, B. W., J. L. McBride, G. J. Holland, T. D. Keenan, N. E. Davidson, and H. H. Hendon, 1989: The Australian summer monsoon circulation during AMEX phase-II. *Mon. Wea. Rev.*, **117**, 2554-2574.

Halverson, J. B., T. Rickenbach, B. Roy, H. Pierce, and E. Williams, 2002: Environmental characteristics of convective systems during TRMM-LBA. *Mon. Wea. Rev.*, **130**, 1493-1509.

Halverson, J., and Coauthors, 2007: NASA's tropical cloud systems and processes experiment - Investigating tropical cyclogenesis and hurricane intensity change. *Bull. Amer. Meteor. Soc.*, **88**, 867-+.

Hamilton, R. A., and J. W. Archbold, 1945: Meteorology of Nigeria and adjacent territory. *Quart. J. Roy. Meteor. Soc.*, **71**, 231-264.

Hartmann, D. L., H. H. Hendon, and R. A. Houze, Jr., 1984: Some implications of the mesoscale circulations in tropical cloud clusters for large-scale dynamics and climate. *J. Atmos. Sci.*, **41**, 113-121.

Haynes, J. M., and G. L. Stephens, 2007: Tropical oceanic cloudiness and the incidence of precipitation: Early results from CloudSat. *Geophys. Res. Lett.*, **34**.

Hirose, M., and K. Nakamura, 2004: Spatiotemporal variation of the vertical gradient of rainfall rate observed by the TRMM precipitation radar. *J. Climate*, **17**, 3378-3397.

Holland, G. J., J. L. McBride, R. K. Smith, D. Jasper, and T. D. Keenan, 1986: The BMRC Australian monsoon experiment - AMEX. *Bull. Amer. Meteor. Soc.*, **67**, 1466-1472.

Houze, R. A., and C. A. Leary, 1976: Comparison of convective mass and heat transports in tropical easterly waves computed by 2 methods. *J. Atmos. Sci.*, **33**, 424-429.

Houze, R. A., and C. P. Cheng, 1977: Radar characteristics of tropical convection observed during GATE

- mean properties and trends over summer season. Mon. Wea. Rev., 105, 964-980.

Houze, R. A., and Coauthors, 2006: The hurricane rainband and intensity change experiment. *Bull. Amer. Meteor. Soc.*, **87**, 1503-+.

Houze, R. A., Jr., 1977: Structure and dynamics of a tropical squall-line system. *Mon. Wea. Rev.*, **105**, 1540–1567.

Houze, R. A., Jr., 1982: Cloud clusters and large-scale vertical motions in the tropics. J. Meteor. Soc. Japan, **60**, 396-410.

Houze, R. A., Jr., 1989: Observed structure of mesoscale convective systems and implications for large-scale heating. *Quart. J. Royal Meteor. Soc.*, **115**, 425-461.

Houze, R. A., Jr., 1993: Cloud Dynamics. Academic Press, San Diego, 573 pp.

Houze, R. A., Jr., 1997: Stratiform precipitation in regions of convection: A meteorological paradox? *Bull. Amer. Meteor. Soc.*, **78**, 2179-2196.

Houze, R. A., Jr., and A. K. Betts, 1981: Convection in GATE. Rev. Geophys. Space Phys., 19, 541-576.

Houze, R. A., Jr., and D. D. Churchill, 1987: Mesoscale organization and cloud microphysics in a Bay of Bengal depression. *J. Atmos. Sci.*, **44**, 1845-1867.

Houze, R. A., Jr., D. C. Wilton, and B. F. Smull, 2007: Monsoon convection in the Himalayan region as seen by the TRMM Precipitation Radar. *Quart. J. Roy. Meteor. Soc.*, **133**, 1389-1411.

Houze, R. A., Jr., S. Brodzik, C. Schumacher, S. E. Yuter, and C. R. Williams, 2004: Uncertainties in oceanic radar rain maps at Kwajalein and implications for satellite validation. *J. Appl. Meteor.*, **43**, 1114-1132.

Houze, R. A., Jr., S. G. Geotis, F. D. Marks, Jr., and A. K. West, 1981: Winter monsoon convection in the vicinity of North Borneo. Part I: Structure and time variation of the clouds and precipitation. *Mon. Wea. Rev.*, **109**, 1595-1614.

Houze, R. A., Jr., S. S. Chen, D. E. Kingsmill, Y. Serra, and S. E. Yuter, 2000: Convection over the Pacific warm pool in relation to the atmospheric Kelvin-Rossby wave. *J. Atmos. Sci.*, **57**, 3058-3089.

Hudlow, M. D., 1979: Mean rainfall patterns for the 3 phases of GATE. J. Appl. Meteor., 18, 1656-1669.

Iguchi, T., T. Kozu, R. Meneghini, J. Awaka, and K. Okamoto, 2000: Rain-profiling algorithm for the TRMM Precipitation Radar. *J. Appl. Meteor.*, **39**, 2038-2052.

Johnson, R. H, and R. A. Houze, Jr., 1987: Precipitating cloud systems of the Asian monsoon. *Monsoon Meteorology*, X, 298-353, C.-P. Chang and T. N. Krishnamurti, Eds., Oxford University Press.

Johnson, R. H., 1984: Partitioning tropical heat and moisture budgets into cumulus and mesoscale components: Implications for cumulus parameterization. *Mon. Wea. Rev.*, **112**, 1590-1601.

Johnson, R. H., S. A. Aves, P. E. Ciesielski, and T. D. Keenan, 2005: Organization of oceanic convection during the onset of the 1998 East Asian Summer Monsoon. *Mon. Wea. Rev.*, **133**, 131-148.

Johnson, R. H., T. M. Rickenbach, S. A. Rutledge, P. E. Ciesielski, and W. H. Schubert, 1999: Trimodal characteristics of tropical convection. *J. Climate*, **12**, 2397-2418.

Jorgensen, D. P., 1984: Mesoscale and convective-scale characteristics of mature hurricanes .1. General observations by research aircraft. *J. Atmos. Sci.*, **41**, 1268-1285.

Jorgensen, D. P., and P. T. Willis, 1982: A Z-R relationship for hurricanes. J. Appl. Meteor., 21, 356-366.

Jorgensen, D. P., M. A. LeMone, and S. B. Trier, 1997: Structure and evolution of the 22 February 1993 TOGA COARE squall line: Aircraft observations of precipitation, circulation, and surface energy fluxes. *J. Atmos. Sci.*, **54**, 1961-1985.

Kakar, R., M. Goodman, R. Hood, and A. Guillory, 2006: Overview of the Convection and Moisture Experiment (CAMEX). J. Atmos. Sci., 63, 5-18.

Keenan, T. D., and co-authors, 2000: The Maritime Continent Thunderstorm Experiment (MCTEX): Overview and some results. *Bull. Amer. Meteor. Soc.*, **81**, 2433-2455.

Keenan, T. D., and R. E. Carbone, 1992: A preliminary morphology of precipitation systems in tropical northern Australia. *Quart. J. Roy. Meteor. Soc.*, **118**, 283-326.

Keenan, T. D., B. R. Morton, S. Z. Xu, and K. Nyguen, 1990: Some characteristics of thunderstorms over Bathurst and Melville islands near Darwin, Australia. *Quart. J. Roy. Meteor. Soc.*, **116**, 1153-1172.

Keenan, T. D., J. McBride, G. Holland, N. Davidson, and B. Gunn, 1989a: Diurnal-variations during the Australian monsoon experiment (AMEX) Phase-II. *Mon. Wea. Rev.*, **117**, 2535-2552.

Keenan, T. D., M. J. Manton, G. J. Holland, and B. R. Morton, 1989b: The Island Thunderstorm Experiment (ITEX) – A study of tropical thunderstorms in the Maritime Continent. *Bull. Amer. Meteor. Soc.*, **70**, 152-159.

Kozu, T., and co-authors, 2001: Development of precipitation radar onboard the Tropical Rainfall Measuring Mission (TRMM) satellite. *IEEE Transactions on Geosciences and Remote Sensing*, **39**, 102-116.

Kummerow, C., W. Barnes, T. Kozu, J. Shiue, and J. Simpson, 1998: The Tropical Rainfall Measuring Mission (TRMM) sensor package. *J. Atmos. Oceanic Technol.*, **15**, 809-817.

Lau, K. M., Y. H. Ding, J. T. Wang, R. Johnson, T. Keenan, R. Cifelli, J. Gerlach, O. Thiele, T. Rickenbach, S. C. Tsay, and P. H. Lin, 2000: A report of the field operations and early results of the South China Sea Monsoon Experiment (SCSMEX). *Bull. Amer. Meteor. Soc.*, **81**, 1261-1270.

Laurent, H., L. A. T. Machado, C. A. Morales, and L. Durieux, 2002: Characteristics of the Amazonian mesoscale convective systems observed from satellite and radar during the WETAMC/LBA experiment. *J. Geophys. Res.*, **107**, 8054, doi: 10.2001JD000337.

Leary, C. A., and R. A. Houze, 1979b: Melting and evaporation of hydrometeors in precipitation from the anvil clouds of deep tropical convection. *J. Atmos. Sci.*, **36**, 669-679.

Leary, C. A., and R. A. Houze, 1980: The contribution of mesoscale motions to the mass and heat fluxes of an intense tropical convective system. *J. Atmos. Sci.*, **37**, 784-796.

Leary, C. A., and R. A. Houze, Jr., 1979a: The structure and evolution of convection in a tropical cloud cluster. *J. Atmos. Sci.*, **36**, 437-457.

Lemone, M. A., 1983: Momentum transport by a line of cumulonimbus. J. Atmos. Sci., 40, 1815-1834.

LeMone, M. A., E. J. Zipser, and S. B. Trier, 1998: The role of environmental shear and thermodynamic conditions in determining the structure and evolution of mesoscale convective systems during TOGA COARE. J. Atmos. Sci., 55, 3493-3518.

Lin, J., B. Mapes, M. Zhang, and M. Newman, 2004: Stratiform precipitation, vertical heating profiles, and the Madden-Julian Oscillation. J. Atmos. Sci., **61**, 296-309.

Liu, C. T., and E. J. Zipser, 2005: Global distribution of convection penetrating the tropical tropopause. *J. Geophys. Res.*, **110**.

Liu, G., and Y. Fu, 2001: The characteristics of tropical precipitation profiles as inferred from satellite radar measurements. *J. Meteor. Soc. Japan*, **79**, 131-143.

Lopez, R. E., 1973: Cumulus convection and larger scale circulations. 2. Cumulus and mesoscale interactions. *Mon. Wea. Rev.*, **101**, 856-870.

Lopez, R. E., 1976: Radar characteristics of cloud populations of tropical disturbances in Northwest Atlantic. *Mon. Wea. Rev.*, **104**, 268-283.

Lopez, R. E., 1977: Lognormal distribution and cumulus cloud populations. *Mon. Wea. Rev.*, **105**, 865-872.

Mace, G. G., R. Marchand, Q. Q. Zhang, and G. Stephens, 2007: Global hydrometeor occurrence as observed by CloudSat: Initial observations from summer 2006. *Geophys. Res. Lett.*, **34**.

Machado, L. A. T., H. Laurent, and A. A. Lima, 2002: Diurnal march of the convection observed during TRMM-WETAMC/LBA. J. Geophys. Res., 107, 8064, doi: 10.2001JD000338.

Mapes, B. E., and J. L. Lin, 2005: Wind divergence - rainfall relationships in 9919 hours of tropical single

Doppler radar data. Mon. Wea. Rev., 133, 1808-1824.

Mapes, B. E., and R. A. Houze, Jr., 1992: An integrated view of the 1987 Australian monsoon and its mesoscale convective systems. Part I: Horizontal structure. *Quart. J. Roy. Meteor. Soc.*, **118**, 927-963.

Mapes, B. E., and R. A. Houze, Jr., 1993: An integrated view of the 1987 Australian monsoon and its mesoscale convective systems. Part II: Vertical structure. *Quart. J. Roy. Meteor. Soc.*, **119**, 733-754.

Mapes, B. E., and R. A. Houze, Jr., 1995: Diabatic divergence profiles in western Pacific mesoscale convective systems. J. Atmos. Sci., 52, 1807-1828.

Mapes, B. E., S. Tulich, J. Lin, and P. Zuidema, 2006: The mesoscale convection life cycle: Building block or prototype for large-scale tropical waves? *Dyn. Atmos. Oceans*, **42**, 3-29.

Marks, F. D., and R. A. Houze, 1984: Airborne Doppler radar observations in Hurricane Debby. *Bull. Amer. Meteor. Soc.*, **65**, 569-582.

Marks, F. D., and R. A. Houze, 1987: Inner core structure of Hurricane Alicia from airborne doppler radar observations. *J. Atmos. Sci.*, **44**, 1296-1317.

May, P. T., J. H. Mather, G. Vaughan, C. Jakob, G. M. McFarquhar, K. N. Bower, and G. G. Mace, 2008: The tropical warm pool international cloud experiment. *Bull. Amer. Meteor. Soc.*, **89**, 629-+.

May, P. T., T. D. Keenan, D. S. Zrnic, L. D. Carey, and S. A. Rutledge, 1999: Polarimetric radar measurements of tropical rain at a 5-cm wavelength. *J. Appl. Meteor.*, **38**, 750-765.

Maynard, R. H., 1945: Radar and weather. J. Meteor., 2, 214-226.

Moncrieff, M. W., and M. J. Miller, 1976: Dynamics and simulation of tropical cumulonimbus and squall lines. *Quart. J. Roy. Meteor. Soc.*, **102**, 373-394.

Murty, V. R., A. K. Roy, and K. R. Biswas, 1965: Radar echo intensities below bright band. J. Atmos. Sci., 22, 91-&.

Nesbitt, S. W., and E. J. Zipser, 2003: The diurnal cycle of rainfall and convective intensity according to three years of TRMM measurements. *J. Climate*, **16**, 1456-1475.

Nesbitt, S. W., E. J. Zipser, and D. J. Cecil, 2000: A census of precipitation features in the tropics using TRMM: Radar, ice scattering, and ice observations. *J. Climate*, 13, 4087-4106.

Pereira, L. G., and S. A. Rutledge, 2006: Diurnal cycle of shallow and deep convection for a tropical land and an ocean environment and its relationship to synoptic wind regimes. *Mon. Wea. Rev.*, **134**, 2688-2701.

Petersen, W. A., and S. A. Rutledge, 2001: Regional variability in tropical convection: Observations from TRMM. *J. Climate*, **14**, 3566-3586.

Petersen, W. A., S. W. Nesbitt, R. J. Blakeslee, R. Cifelli, P. Hein, and S. A. Rutledge, 2002: TRMM observations of intraseasonal variability in convective regimes over the Amazon. *J. Climate*, **15**, 1278-1294.

Rauber, R. M., and Coauthors, 2007: Rain in shallow cumulus over the ocean - The RICO campaign. *Bull. Amer. Meteor. Soc.*, **88**, 1912-+.

Raymond, D. J., and Coauthors, 2004: EPIC2001 and the coupled ocean-atmosphere system of the tropical east Pacific. *Bull. Amer. Meteor. Soc.*, **85**, 1341-+.

Reasor, P. D., M. T. Montgomery, F. D. Marks, and J. F. Gamache, 2000: Low-wavenumber structure and evolution of the hurricane inner core observed by airborne dual-Doppler radar. *Mon. Wea. Rev.*, **128**, 1653-1680.

Rickenbach, T. M., 2004: Nocturnal cloud systems and the diurnal variation of clouds and rainfall in southwestern Amazonia. *Mon. Wea. Rev.*, **132**, 1201-1219.

Rickenbach, T. M., and S. A. Rutledge, 1998: Convection in TOGA COARE: Horizontal scale, morphology, and rainfall production, *J. Atmos. Sci.*, **55**, 2715–2729.

Rickenbach, T. M., R. N. Ferreira, J. B. Halverson, D. L. Herdies, and M. A. F. Silva Dias, 2002:

Modulation of convection in the southwestern Amazon basin by extratropical stationary fronts. J. Geophys. Res., 107, 8040, 10.1029/2000JD000263, 2002.

Riehl, H., and J. S. Malkus, 1958: On the heat balance in the equatorial trough zone. *Geophysica*, **6**, 503-538.

Riehl, H., and J. S. Simpson, 1979: The heat balance in the equatorial trough zone, revisited. *Contrib. Atmos. Phys.*, **52**, 287-305.

Rinehart, R. E., 2004: Radar for Meteorologists. Rinehart Publications, Columbia, MO, 482 pp.

Roux, F., J. Testud, M. Payen, and B. Pinty, 1984: West-African squall-line thermodynamic structure retrieved from dual-Doppler radar observations. J. Atmos. Sci., 41, 3104-3121.

Russell, P. B., L. Pfister, and H. B. Selkirk, 1993: The tropical experiment of the stratosphere-troposphere exchange project (STEP) - Science objectives, operations, and summary findings. *J. Geophys. Res.*, **98**, 8563-8589.

Rutledge, S. A., E. R. Williams, and T. D. Keenan, 1992: The down under Doppler and electricity experiment (DUNDEE) - Overview and preliminary results. *Bull. Amer. Meteor. Soc.*, **73**, 3-16.

Schumacher, C., and R. A. Houze, Jr., 2000: Comparison of radar data from the TRMM satellite and Kwajalein oceanic validation site. *J. Appl. Meteor.*, **39**, 2151-2164.

Schumacher, C., and R. A. Houze, Jr., 2003a: Stratiform rain in the tropics as seen by the TRMM Precipitation Radar. *J. Climate*, **16**, 1739-1756.

Schumacher, C., and R. A. Houze, Jr., 2003b: The TRMM Precipitation Radar's view of shallow, isolated rain. J. Appl. Meteor., 42, 1519-1524.

Schumacher, C., R. A. Houze, Jr., and I. Kraucunas, 2004: The tropical dynamical response to latent heating estimates derived from the TRMM Precipitation Radar. J. Atmos. Sci., 61, 1341-1358.

Senn, H. V., and H. W. Hiser, 1959: On the origin of hurricane spiral rain bands. J. Meteor., 16, 419-426.

Serra, Y. L., and R. A. Houze, Jr., 2002: Observations of the variability on synoptic time scales in the east Pacific ITCZ. J. Atmos. Sci., **59**, 1723-1743.

Shige, S., Y. N. Takayabu, W. K. Tao, and D. E. Johnson, 2004: Spectral retrieval of latent heating profiles from TRMM PR data. Part I: Development of a model-based algorithm. *J. Appl. Meteor.*, **43**, 1095-1113.

Short, D. A., and K. Nakamura, 2000: TRMM radar observations of shallow precipitation over the tropical oceans. J. Climate, 13, 4107-4124.

Short, D. A., P. A. Kucera, B. S. Ferrier, J. C. Gerlach, S. A. Rutledge, and O. W. Thiele, 1997: Shipboard radar rainfall patterns within the TOGA COARE IFA. *Bull. Amer. Meteor. Soc.*, **78**, 2817-2836.

Silva Dias MAF and coauthors, 2002: Cloud and rain processes in a biosphere-atmosphere interaction context in the Amazon Region. J. Geophys. Res., **107**, 8072, doi: 10.2001JD000335.

Simpson, J., R. F. Adler, and G. R. North, 1988: Proposed Tropical Rainfall Measuring Mission (TRMM) satellite. *Bull. Amer. Meteor. Soc.*, **69**, 278-295.

Sobel, A. H., S. E. Yuter, C. S. Bretherton, and G. N. Kiladis, 2004: Large-scale meteorology and deep convection during TRMM KWAJEX. *Mon. Wea. Rev.*, **132**, 422-444.

Sommeria, G., and J. Testud, 1984: COPT-81 - A field experiment designed for the study of dynamics and electrical-activity of deep convection in continental tropical regions. *Bull. Amer. Meteor. Soc.*, **65**, 4-10.

Steiner, M., R. A. Houze, Jr., and S. E. Yuter, 1995: Climatological characterization of three-dimensional storm structure from operational radar and rain gauge data. *J. Appl. Meteor.*, **34**, 1978-2007.

Stephens, G. L., and Coauthors, 2002: The cloudsat mission and the a-train - A new dimension of spacebased observations of clouds and precipitation. *Bull. Amer. Meteor. Soc.*, **83**, 1771-1790. Stevens, B., and Coauthors, 2003: Dynamics and chemistry of marine stratocumulus - Dycoms-II. Bull. Amer. Meteor. Soc., 84, 579-+.

Stevens, B., and Coauthors, 2005: Pockets of open cells and drizzle in marine stratocumulus. *Bull. Amer. Meteor. Soc.*, **86**, 51-+.

Straub, K. H., and G. N. Kiladis, 2002: Observations of a convectively coupled Kelvin wave in the eastern Pacific ITCZ. J. Atmos. Sci., 59, 30-53.

Szoke, E. J., E. J. Zipser, and D. P. Jorgensen, 1986: A radar study of convective cells in mesoscale systems in GATE. 1. Vertical profile statistics and comparison with hurricanes. *J. Atmos. Sci.*, **43**, 182-197.

Takayabu, Y. N., 2001: Spectral representation of rain profiles and diurnal variations observed with TRMM PR over the equatorial area. *Geophys. Res. Lett.*, **29**, 1584, doi: 10.1029/2001GL014113.

Tao, W. K., S. Lang, W. S. Olson, R. Meneghini, S. Yang, J. Simpson, C. Kummerow, E. Smith, J. Halverson, 2001: Retrieved vertical profiles of latent heat release using TRMM rainfall products for February 1998. *J. Appl. Meteor.*, **40**, 957-982.

Thompson, R. M., Jr., S. W. Payne, E. E. Recker, and R. J. Reed, 1979: Structure and properties of synoptic-scale wave disturbances in the intertropical convergence zone of the eastern Atlantic. *J. Atmos. Sci.*, **36**, 53-72.

Tokay, A., and D. A. Short, 1996: Evidence from tropical raindrop spectra of the origin of rain from stratiform versus convective clouds. *J. Appl. Meteor.*, **35**, 355-371.

Toracinta, E. R., D. J. Cecil, E. J. Zipser, and S. W. Nesbitt, 2002: Radar, passive microwave, and lightning characteristics of precipitating systems in the tropics. *Mon. Wea. Rev.*, **130**, 802-824.

Wang, J. J., 2004: Evolution and structure of the mesoscale convection and its environment: A case study during the early onset of the southeast Asian summer monsoon. *Mon. Wea. Rev.*, **132**, 1104-1120.

Wang, J. J., and L. D. Carey, 2005: The development and structure of an oceanic squall-line system during the South China Sea Monsoon Experiment. *Mon. Wea. Rev.*, **133**, 1544-1561.

Webster, P. J., and R. A. Houze, Jr., 1991: The Equatorial Mesoscale Experiment (EMEX): An overview. *Bull. Amer. Meteor. Soc.*, **72**, 1481-1505.

Webster, P. J., and R. Lucas, 1992: TOGA COARE: The Coupled Ocean-Atmosphere Response Experiment. *Bull. Amer. Meteor. Soc.*, **73**, 1377-1416.

Wexler, H., 1947: Structure of hurricanes as determined by radar. Annals of the New York Academy of Sciences, 48, 821-&.

Williams, E. R., S. A. Rutledge, S. G. Geotis, N. Renno, E. Rasmussen, and T. Rickenbach, 1992: A radar and electrical study of tropical hot towers. *J. Atmos. Sci.*, **49**, 1386-1395.

Willoughby, H. E., J. A. Clos, and M. G. Shoreibah, 1982: Concentric eye walls, secondary wind maxima, and the evolution of the hurricane vortex. J. Atmos. Sci., **39**, 395-411.

Wolff, D. B., and Coauthors, 2005: Ground Validation for the Tropical Rainfall Measuring Mission (TRMM). J. Atmos. Oceanic Tech., 22, 365-380.

Yanai, M., S. Esbensen, and J.-H. Chu, 1973: Determination of Bulk Properties of Tropical Cloud Clusters from Large-Scale Heat and Moisture Budgets. J. Atmos. Sci., 30, 611–627.

Yuter, S. E., and R. A. Houze, 2000: The 1997 Pan American Climate Studies Tropical Eastern Pacific Process Study. Part I: ITCZ region. *Bull. Amer. Meteor. Soc.*, **81**, 451-481.

Yuter, S. E., and R. A. Houze, Jr., 1997: Measurements of raindrop-size distribution over the Pacific warm pool and implications for Z-R relations. *J. Appl. Meteor.*, **36**, 847-867.

Yuter, S. E., R. A. Houze, Jr., E. A. Smith, T. T. Wilheit, and E. Zipser, 2005: Physical characterization of tropical oceanic convection observed in KWAJEX. J. Appl. Meteor., 44, 385-415.

Yuter, S. E., Y. L. Serra, and R. A. Houze, 2000: The 1997 Pan American Climate Studies Tropical Eastern Pacific Process Study. Part II: Stratocumulus region. *Bull. Amer. Meteor. Soc.*, **81**, 483-490.

Zipser, E. J., 1969: The role of organized unsaturated convective downdrafts in the structure and rapid decay of an equatorial disturbance. *J. Appl. Meteor.*, **8**, 799-814.

Zipser, E. J., and K. R. Lutz, 1994: The vertical profile of radar reflectivity of convective cells: A strong indicator of storm intensity and lightning probability? *Mon. Wea. Rev.*, **122**, 1751-1759.

Zipser, E. J., D. J. Cecil, C. T. Liu, S. W. Nesbitt, and D. P. Yorty, 2006: Where are the most intense thunderstorms on earth? *Bull. Amer. Meteor. Soc.*, **87**, 1057-+.

Biographical Sketch

Courtney Schumacher received her Ph.D. in atmospheric sciences from the University of Washington, Seattle, Washington, USA in spring 2003 and she joined the Department of Atmospheric Sciences at Texas A&M University, College Station, Texas, USA as an Assistant Professor in fall 2003. She has taken part in multiple tropical field campaigns and has been an active member of the TRMM science team since the launch of the satellite in 1997. Dr. Schumacher is also a member of the American Meteorological Society and the American Geophysical Union.