# SOLAR IRRADIATION FUNDAMENTALS

# Zekâi Şen

Istanbul Technical University, Maslak 34469, Istanbul, Turkey.

**Keywords**: Albedo, astronomy, cloud index, diffuse radiation, eccentricity, electromagnetic, equation of time, global radiation, meteorology, radiation, solar constant, solar time.

## **Contents**

- 1. Introduction
- 2. The Sun
- 3. Atmospheric effects and Electro-magnetic Radiation (EMR) spectrum
- 4. Astronomic effects
- 5. Meteorological effects
- 6. Topographic effects
- 7. Solar parameters
- 8. Solar radiation modeling
- 9. Astronomic calculations
- 10. Solar-Hydrogen Energy
- 11. Conclusions

Glossary

Bibliography

Biographical Sketch

# Summary

Among the renewable and environmentally friendly energy sources Sun's radiation plays the most significant share, which is not yet fully developed but has the highest potential in the future as heater, photovoltaic and especially solar-hydrogen energy alternatives. In particular, solar energy systems are recognized as a primary technology in the medium and long-term energy sources, which is capable to reduce global warming effects and climate change impacts also. It is, therefore, necessary a good understanding of the fundamentals of the solar irradiation with its astronomic, meteorological and geographic features for proper modeling studies, potentially feasible locations, sustainability prior to any innovative instrument and technological improvements and developments for the service of future human demands. The key issues for the further applications of solar energy technology, engineering analysis and modeling lie in the proper understanding of solar radiation fundamentals.

According to the aforementioned significance of the solar energy source an overview on the solar irradiation fundamentals are presented in this chapter.

## 1. Introduction

Energy is in a continuous conversion from one type to another. Various conversions appear continuously or intermittently, which imply scientifically that there is energy

conversion in terms of energy balance in the evolution of any natural or artificial phenomenon. It is possible to visualize that energy conversion and conservation are among the most significant features that dominate the possibility of continuous alteration features in atmosphere, lithosphere, hydrosphere, biosphere and cryosphere. These various spheres imbed accumulation, distribution, transmission, conversion, conservation and movement of energy and consequently human beings seek to abstract energy for their benefits from such spheres. Hence, there is a continuous stage of open energy chain in nature, which is clean and does not expose significant damage to the environment. This brings to the mind about the initial source of energy and subsequent conversions. No doubt, the unlimited source is the Sun, which depreciates itself for the service and satisfaction of the energy needs in the universe.

The source of almost every type of energy is the solar irradiation in the form of electromagnetic radiation (EMR) waves that reach the Earth surface. Present Earth is almost 4.5 billion years of age and since then its surface and subsurface compositions have changed continuously and there are numerous hidden paleo-surfaces that were functional at various stages of geological epochs. In addition to tectonic movements, natural burial of paleo-surfaces are partially due to wind and water movements that obtain energy from the Sun. Coal, oil, asphalt and natural gas remnants are different types of energy sources and they are deposits of biomass from time immemorial. Due to their burials they are referred to as fossil fuels, which were once active in the atmosphere, hydrosphere and biosphere. These readily available deposits and their rather easy conversions into practically usable energy types gave rise to extraction and exploitation in unprecedented rates since a century. On the contrary, fossil energy usage means the return of polluting gases, especially carbon dioxide (CO<sub>2</sub>), into atmosphere and hence atmospheric chemical composition changes, which show undesirable implications in the weather and climate events even leading to present climate change (global warming, greenhouse effect) impacts.

Since the global energy crisis in 1973 many countries started to seek clean and renewable energy resources for future use with research and development activities. Such activities have increased unprecedented in recent years and it is expected that this trend will continue even in an increasing rate in the coming decades.

Energy policy should help to guarantee the future supply of energy and regulate the necessary conversions and replacements of fossil energy sources with renewable alternatives. International cooperation on the climate change issue is a prerequisite for achieving cost-effective, fair and reasonable solutions for future sustainability. At the focus of all renewable energy alternative sources is the Sun's radiation, which is an undeletable energy source for future generations.

## 2. The Sun

Sun plays dominant role since geological time scale immemorial for different natural activities in the universe at large and in the Earth at particular concerning the formation of fossil and renewable energy sources. It will continue to do so until the end of the Earth's remaining life, which is predicted as about 5 billion years. Deposited fossil fuels that are used through the combustion are expected to last circa 300 years at the most in

the form of coal, but then onwards the human beings will be confronted to remain with the renewable energy resources only apart from nuclear energy.

The diameter of the Sun is  $2R = 1.39 \times 10^6$  km, it is an internal energy generator and distributor for other planets such as the Earth. It is estimated that 90% of the energy is generated in the inner zone between 0 and 0.20R, which contains 40% of the Sun mass and it is referred to as the core. The core material temperature varies between  $8 \times 10^6$  °K and  $40 \times 10^6$  °K and the density is estimated as about 100 times that of water. The radiation zone extends from 0.2R to 0.7R, which is comparatively cooler than the core. At a distance 0.7R from the center, the temperature drops to about 130,000 °K, where the density is about 70 kg/m³. Finally, the convection zone as the outer cover of the sun extends from 0.7R to 1.0R with temperature of about 5,000 °K and the density 10 -5 kg/m³. Figure 1 shows a representative form of all three stages.

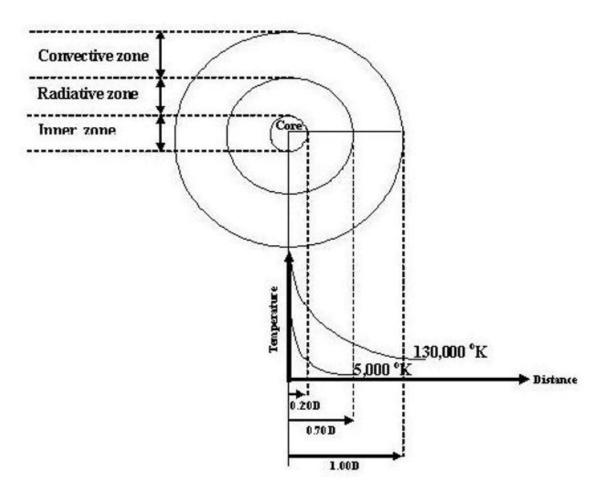


Figure 1. Sun layers

The observed surface of the Sun is composed of irregular convection cells with dimensions of about 1,000 - 3,000 km and with cell life time of a few minutes. Small dark areas on the solar surface are referred to as pores, which have the same order of magnitude as the convective cells and larger dark areas are sunspots at various sizes. The outer layer of the convective zone is the photosphere with a density of about 10<sup>-4</sup> that of air at sea level. It is essentially opaque as the gases are strongly ionized and able

to absorb and emit a continuous spectrum of EMR. The photosphere is the source of most solar radiation. There is the recessing layer above the photosphere with cooler gases of several hundred kilometers deep. Surrounding this layer is the chromosphere with a depth of about 10,000 km, which is a gaseous layer with temperatures somewhat higher than that of the photosphere but with lower density. Still further out is the cornea, which is a region of very low density and very high temperature (about  $10^6$  °K). The solar radiation is the composite result of abovementioned several layers.

An account of the Earth's energy sources and demand cannot be regarded as complete without a discussion of the Sun, the solar system and the place of the Earth within this system. In general, the Sun supplies the energy absorbed in short terms by the Earth's atmosphere and oceans, but in the long terms by the lithosphere where the fossil fuels are embedded. Conversion of some of the Sun's energy into thermal energy drives the general atmospheric circulation (Becquerel, 1839). A small portion of this energy in the atmosphere appears in the form of kinetic energy as winds, which in turn drive the ocean circulation. Some of the intercepted solar energy by the plants is transformed virtually by photosynthesis into biomass. In turn, a large portion of this is ultimately converted into heat energy by chemical oxidation within the bodies of animals and by the decomposition and burning of plants. On the other hand, a very small proportion of the photosynthetic process produces organic sediments, which may eventually be transformed into fossil fuels. It is estimated that the solar radiation intercepted by the Earth in 10 days is equivalent to the heat which would be released by the combustion of all known reserves of fossil fuels on Earth.

Sun can be regarded as a huge furnace in which hydrogen atoms fuse into helium at immensely high temperatures. The Sun is a big ball of plasma composed primarily of H (70%) and He (27%) and small amounts of other atoms or elements (3%). Plasma is a space where the electrons are separated from the nuclei because the temperature is so high and accordingly kinetic energies of nuclei and electrons are also high. Protons are converted into He nuclei plus energy by the process of fusion. Such a reaction is extremely exothermal and the free energy per He nuclei is 25.5 eV or 1.5x10<sup>8</sup> (kcal/gr). The mass of four protons 4x1.00723 is greater than the mass of the produced He nucleus 4.00151 by 0.02741 mass units. This small excess of matter is converted directly to EMR and is the unlimited source of solar energy. The source of almost all renewable energy is the enormous fusion reactor in the Sun, which converts H into He at the rate of 4x10<sup>6</sup> tones per second. The theoretical predictions show that conversion of four H atoms (i.e. four protons) into the He using carbon nuclei as catalyst will last about 10<sup>11</sup> years before H is exhausted. The energy generated in the core of the Sun must be transferred towards its surface for radiation into the space. Protons are converted into He nuclei and because the mass of the helium nucleus is less than the mass of the four protons, the difference in mass (around 5x10<sup>9</sup> kg/sec) is converted into energy, which is transferred to the surface where electromagnetic radiation and some particles go off into space, which is known as solar wind (Sen, 2008).

Sun radiates EMR energy in terms of photons which are light particles. Almost onethird of this incident energy on the Earth is reflected back, rest is absorbed, and eventually retransmitted to deep space in terms of long-wave infrared radiation (Section 5). The total power that is incident on the Earth's surface from the Sun every year is  $1.73 \times 10^{14}$  kW and this is equivalent to  $1.5 \times 10^{18}$  kWh annually, which is equivalent to  $1.9 \times 10^{14}$  ton coal equivalent (tce). Compared to the annual world consumption of almost  $10^{10}$  tce, this is a very huge and unappreciable amount. It is approximately about 10,000 times greater than what is consumed on the Earth annually. This energy is considered as uniformly spread over the Earth's surface and hence, the amount that falls on one square meter at noon time, is about 1000 W in the tropical (equatorial) regions (Section 7.3.1). The amount of solar power available per unit area is known as irradiance or radiant-flux density. This solar power density varies with latitude, elevation and season of the year in addition to time in a particular day as in Figure 2.

# \$80\\ 1900-2200 1600-1900 1300-1600 1000-1300 700-1000 200\\

# ANNUAL SOLAR IRRADIATION (kWh/m2)

Figure 2. Global solar irradiation distribution

A horizontal surface immediately under the Sun would receive 1360 W/m². Along the same longitude but at different latitudes the horizontal surface receives smaller solar radiation from the equator towards the polar region. If the Earth rotates around the vertical axis to the Earth-Sun plane, then any point on the Earth surface receives the same amount of radiation throughout the year. However, Earth rotates around an axis which is inclined with the Earth-Sun plane, and therefore, the same point receives different amounts of solar irradiation in different days and times in a day throughout the year (Section 4). Hence, seasons start to play role in the incident solar radiation variation. Additionally, diurnal variations are also effective due to day and night succession. An important feature is the absence of seasons at the tropics and the extremes of six-month summer and six-month winter at the poles, (Dunn, 1986).

Most of the developing countries lie within the tropical belt of the world where there are high solar power densities, and consequently, they want to exploit this source in the most beneficial ways. On the other hand, about 80% of the world's population lives

between latitudes 35°N and 35°S. These regions receive Sun radiation for almost 3,000 to 4,000 hours per year. In solar power density terms, this is equivalent to around 2,000 kWh/year again tee as 0.25. Additionally, in these low latitude regions, seasonal Sunlight hour changes are not significant. It means that these areas receive Sun radiation almost uniformly throughout the whole year.

The practical applications and beneficial use of the solar radiation require consideration of practical and engineering aspects, where the efficient and sustainable use of the solar energy comes into view. For instance, in any design of solar energy powered device, it is necessary to know how the power density will vary during the day (Section 5), from season to season, and also the effect of tilting a collector surface at some angle to the horizontal (Section 9.3).

# 3. Atmospheric Effects and Electromagnetic Radiation (EMR) Spectrum

The atmosphere drives almost 100% of its energy from the Sun. Briefly, radiation is the transfer of energy through matter or space by electric or magnetic fields suitably called electromagnetic waves. High energy waves are emitted from the tiniest particles in the nucleus of an atom, whereas low energy is associated with larger atoms and molecules. Highest energy waves are known as radioactivity since they are generated by the splitting (fission) or joining (fusion) of particles and low energy results from vibration and collision of molecules. The solar radiation is partially absorbed by matter of increasing size, first by exciting electrons as in ionization and then by simulating molecular activity at lower energy levels. The latter is sensed as heat. Hence radiation is continuously degraded or dissipated from tiny nuclear particles to bigger molecules of matter.

EMR propagates automatically in the space as a ubiquitous phenomenon originating from the Sun. EMR radiation from the Sun is described by its wavelength,  $\lambda$ , (distance from peak to peak of the wave) and frequency, f, (number of cycles per second). As wave moves by a location its speed, c, can be expressed as,

$$c = \lambda f \tag{1}$$

The spectral distribution of the solar radiation in W/m² per micrometer of wavelength, that is, it gives the power per unit area between the wavelength range of  $\lambda$  and  $\lambda+1$ , where  $\lambda$  is measured in micrometers,  $\mu$ m (Figure 3). The area under the curve gives the total power per square meter radiated by a surface at the specified temperature. The solar spectrum is roughly equivalent to a perfect black body at a temperature of 5,800 °K. After the combined effects of water vapor, aerosol, dust, and adsorption by various molecules in the air, certain frequencies are strongly absorbed and as a result the spectrum received by the Earth's surface is modified due to air mass, AM, as shown in Figure 3. A detailed account of AM is presented in Section 7.3.2.

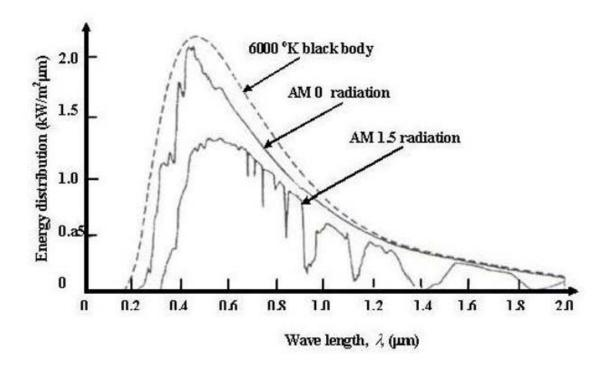


Figure 3. Solar spectrum

As it can be seen from the same figure the maximum solar irradiance is at about the wavelength  $\lambda = 0.5 \, \mu m$ , which is in the region of the visible solar radiation from  $\lambda = 0.4 \, \mu m$  to  $0.7 \, \mu m$  (Figure 4).

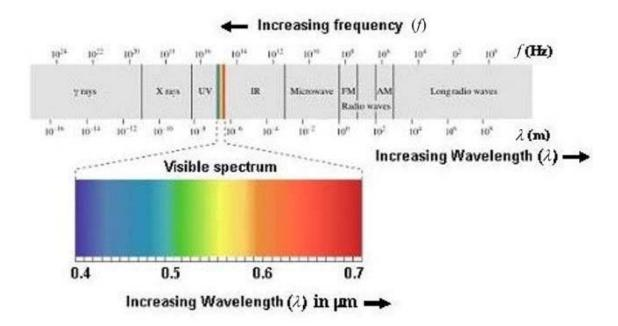


Figure 4. Visible spectrum

EMR spectrum contains wavelengths, which are too long to be seen by the naked eye

(the infra-red) and also wavelengths, which are too short to be visible (the ultra-violet). The range of the visible spectrum is very small with red light having a longer wavelength (0.7  $\mu$ m) than blue light (0.4  $\mu$ m). In nature any rainbow is a familiar example of few color mixtures from the spectrum, whereas white light is just a superposition (mixture) of all the colors. There are detectors for the whole range of EMR and for instance with an infrared detector, it is possible to see objects in the dark.

Details of EMR waves are also shown in Figure 4 as radio waves, microwaves, infrared radiation, visible light, ultraviolet radiation, X-rays and gamma ( $\gamma$ ) rays. The most practical significance of EMR is its carriage of energy and momentum that may be imparted to matter through three types of interaction, namely, conduction, convection and radiation.

The Earth receives its radiation from the Sun at short wavelength around a peak of  $0.5~\mu m$ , whereas it radiates to space at a much lower wavelength around a peak value of  $10~\mu m$ , which is well into the infra-red. EMR waves show particle properties as photons, and in particular, they behave as if they were made up of packets of energy, E, which is related to frequency f as,

$$E = hf (2)$$

where h is the Plank constant,  $h = 6.626 \times 10^{-34} \, \mathrm{Jsec}$ . Planck (1901) determined the relationship between the radiative energy flux emitted from a blackbody and its absolute temperature. Planck's law states a complex (and non-linear) relationship between the energy flux per unit wavelength, the wavelength and the temperature. Two useful derivatives of this law are the Wien law, which states the relationship between the wavelength corresponding to the maximum energy flux output by a blackbody and its absolute temperature. The relationship between the maximum power radiated wavelength  $\lambda_{\mathrm{max}}$ , and the body temperature, T, is given as Wien's law (Collares-Pereira and Rabl, 1979),

$$\lambda_{\text{max}} = 3x10^{-3} T^{-1} \tag{3}$$

where  $\lambda_{\max}$  is given in  $\mu m$ , T is in units of  ${}^{\rm o}K$ . On the other hand, the Stefan-Boltzmann law, which shows the relationship between absolute temperature and the total energy flux, I, emitted by a blackbody, over the entire wavelength range can be written as follows,

$$I = \sigma T^4 \tag{4}$$

where I is in units of W/m<sup>2</sup>, T is in units of  ${}^{\circ}$ K, and  $\sigma$  is a constant equal to  $5.67 \times 10^{-8} \, \mathrm{W m^{-2} K^{-4}}$ .

The EMR spectrum is the range of radiation from very short wavelengths (high frequency) to very long wavelength (low frequency) as in Figure 5. The subsections of

# TO ACCESS ALL THE 66 PAGES OF THIS CHAPTER,

Visit: <a href="http://www.eolss.net/Eolss-sampleAllChapter.aspx">http://www.eolss.net/Eolss-sampleAllChapter.aspx</a>

## **Bibliography**

Akinoglu B.G., Ecevit A. (1990). Construction of a quadratic model using modified Angström coefficients to estimate global solar radiation. *Solar Energy*, **45**: [A new correlation for the estimation of monthly average daily global solar radiation is presented and compared with other methods]

Angström A. (1924). Solar and terrestrial radiation. Q. J. Roy. Met. Soc., **50**:121-125. [The basis equation for the estimation of the total solar radiation is proposed]

ASHRAE (1981). *Handbook of Fundamentals*, Chapter 27, American Society of Heating Refrigerating and Air Conditioning Engineers, New York. [The compilation by a team of coworkers is included concerning the basis for the thermal conductivity data]

Badescu V. (2008). *Modeling Solar Radiation at the Earth's Surface. Recent Advances*. Springer Verlag, 511 pp. [The book is structured along logical lines of progressive thought. Concerning the solar irradiation bias and various modeling techniques]

Barbour M.C., Burk J.H., Pitts, W. D. (1980). Terrestrial Plant Ecology. Menlo, CA, Benjamin/Cummings, pp. 300-305. [Includes some aspects of solar radiation in relation to plants]

Beckman W.A., Klein S.A., Duffie J. A. (1977). *Solar Heating Design by the f-chart Model*, Wiley-Interscience, New York. [This paper is about a practical technique for determining the optimal size of solar space and water heating system]

Becquerel A.E. (1983). Recherges sur les effets de la radiation chimique de la lumiere solaire au moyen des courants electriques produits sous l'influence des rayons solaires" Comptes Rendus de L'Academie des Sciences 1839; 9: 145-149 and 561-567. [It is concerned with conversion of some of the sun's energy into thermal energy that derives the general atmospheric circulation]

Cano D., Monget J.M., Albuisson M., Guillard H., Regas N., Wald L. (1986). A method for the determination of the global solar radiation from meteorological satellite data. *Solar Energy* **37**: 31–39. [A statistical method is presented for the determination of the global solar radiation at ground level. It makes use of data from the meteorological satellites, which provide extensive coverage as well as adequate ground resolution]

Collares-Pereira M., Rabl, A. (1979). The average distribution of solar radiation correlations between diffuse and hemispherical and between daily and hourly insolation values. *Solar Energy*, **22**: 155-164. [The correlations are established by certain investigators between diffuse and hemispherical, and between instantaneous (hourly) values and daily totals of solar radiation]

Diabat'e L., Demarcq H., Michaud-Regas N., Wald L. (1988). Estimating incident solar radiation at the surface from images of the Earth transmitted by geostationary satellites: the Heliosat Project. *International Journal of Solar Energy* **5**: 261–278. [This paper mentions about the values of the relative apparent albedo that may be gained from the counts measured by the satellite sensors]

Dubayah R., Rich, P.M. (1995). Topographic solar radiation models for GIS. *International Journal of Geographical Information Systems*, **9**, 405± 419. [A treatment concerning the theoretical basis of topographic solar radiation models is provided]

Duffie J.A., Beckman, W.A. (1980). *Solar Engineering of Thermal Processes*. John Wiley, New York. [This book presents solar energy principles and their use in engineering]

Dunn P.D. (1986). *Renewable Energies: Sources, conversion and application*. Peter Peregrinus Ltd., 373 pp. [It provides a comprehensive account of renewable energy sources conversion methods]

Dubayah R. (1992). Estimating net solar radiation using Landsat Thematic Mapper and digital elevation

data. Water Resources Research, **28**, 2469± 2484. [A radiative transfer algorithm is combined with digital elevation and satellite reflectance data to model spatial variability in net solar radiation at fine spatial resolution]

Dubayah R., Dozier J., Davis F. (1989). The distribution of clear-sky radiation over varying terrain, in *Proceedings of International Geographic and Remote Sensing Symposium* (Neuilly, France: European Space Agency) **2,** pp. 885± 888. [The flux of *clear-sky* diffuse radiation varies with slope orientation much the same way as the flux of direct solar radiation, hence preserving the spatial variability in total radiation]

Festa R., Ratto F. (1993). Proposal of a numerical procedure to select reference years. *Sol. Energy*, **50**, 9–17. [Indicates the generation of climatic variables for one test reference year using different procedures to select the months]

Forster B.C. (1984). Derivation of atmospheric correction procedures for LANDSAT MSS with particular reference to urban data. *International Journal of Remote Sensing*, **5**, 799± 817. [The complexities and detail of urban scenes make it imperative that atmospheric effects are removed from satellite remotely sensed data prior to analysis]

Fröhlich C., Brusa R.W. (1981). Solar radiation and its variation in time. *Sol. Phys.* **74**, 209. [In order to assess the variability of the solar radiation is analyzed by considering the record of determinations of the total and spectral solar irradiance]

Frouin R., Lingner D.W., Gautier C., Baker K.S., Smith, R.C. (1989). A simple analytical formula to compute clear sky total and photo-synthetically available solar irradiance at the ocean surface. *Journal of Geophysical Research*, **94**, 9731± 9742. *Solar radiation modeling* 497. [A simple yet accurate analytical formula is proposed to compute total and photosynthetically available solar irradiance at the ocean surface under clear skies.]

Graves C. (1998). Reflected radiation. Accessed on August 2000, <a href="http://quake.eas.slu.edu/People/CEGraves/Eas107/notes/node25.html">http://quake.eas.slu.edu/People/CEGraves/Eas107/notes/node25.html</a>.

Gates D.M. (1980). *Biophysical Ecology* (New York: Springer-Verlag). [An introduction to organism response to environment]

Gopinathan K.K. (1988). A general formula for computing the coefficients of the correlation connecting global solar radiation to sunshine duration. *Solar Energy* **41**: 499-502. [Correlations are developed to estimate the Angstrom model parameters for predicting monthly mean daily global solar radiation on a horizontal surface]

Gordon J.M., Reddy T.A. (1988). Time series analysis of daily horizontal solar radiation. *Solar Energy*, **41**: 215-226. [An analysis of the stationary and sequential properties of daily global horizontal solar radiation, on a discrete monthly basis, is presented for a number of locations of widely varying climatic conditions]

Gueymard C. (1993). Mathematically integrable parameterization of clear-sky beam and global irradiances and its use in daily irradiation applications. *Solar Energy*, **50**: 385-389. [A simple parameterized clear-sky short-wave irradiance model is derived from a detailed two-band physical model presented earlier]

Hay J.E. (1984). An assessment of the mesoscale variability of solar radiation at the Earth's surface *Solar Energy*, **32**: 425-434. [Based on a review of existing evidence of mesoscale variability in solar radiation at the earth's surface the conclusion is reached that significant variability does occur at this spatial scale but that full evaluation is hampered by the lack of long term observations]

Hay J.E. (1986). Errors associated with the spatial interpolation of mean solar irradiance. *Solar Energy*, **37**: 135. [The spatial estimation problem solar irradiation is addressed]

Hinrishsen K. (1994). The Angström formula with coefficients having a physical meaning. *Solar Energy*, **52**: 491-495. [Although many nonlinear relations are developed between sunshine duration and radiation it is shown in this paper that the linear relation is the most frequently used worldwide with best results]

Hoyt D.V. (1978). Percent of possible Sunshine and total cloud cover. *Mont. Weat. Rev.*, **105**: 648-652. [This provides the first attempt to analyze the hourly radiation by employing the data of widely separated localities to obtain the curves or the ratio (hourly/daily) for the observed global radiation versus the sunset

hour angle for each hour from 9 a.m. to 3 p.m.]

Hottel H.C. (1976). A simple model for estimating the transmittance of direct solar radiation through clear atmospheres. *Solar Energy*, **18**, 129± 134. [The clear-day all-wavelength transmittance tau of solar radiation directly through the 1962 standard atmosphere to a surface at altitude A is found to fit a simple mixed-gray-gas model (1 black, 1 gray, 1 clear) with a maximum error of 0.4 percent]

Ineichen P., Perez R. (1999). Derivation of cloud index from geostationary satellites and application to the production of solar irradiance and daylight illuminance data. *Theoretical and Applied Climatology*, **64**: 119–130. [The relationship between satellite count, global irradiance and other solar and illumination resource components is investigated]

Iqbal M. (1979). Correlation of average diffuse and beam radiation with hours of bright sunshine. *Solar Energy*, **23**: 169-173. [The paper presents empirical equations developed to correlate the average daily horizontal diffuse and beam radiation with the fraction of maximum possible number of bright sunshine hours]

Iqbal M. (1983). An Introduction to Solar Radiation. Academic-Press, Toronto. [It is a book for energy analysts, designers of thermal devices, photovoltaic engineers, architects, agronomists, and hydrologists who must calculate an amount of solar radiation incident on a surface]

Klein S.A. (1977). Calculation of monthly average insolation on tilted surfaces. *Solar Energy*, **19**: 325. [A simple method of estimating the average daily radiation for each calendar month on surfaces facing directly towards the equator was presented]

Kreith F., Kreider J. F. (1978). *Principles of Solar Engineering* (New York: McGraw-Hill). [It combines a basic technical understanding with an appreciation of the economic aspects of utilizing nonrenewable energy sources]

Kondratyev K.Ya. (1965). *Radiative heat exchange in the atmosphere*. Pergamon Press. Oxford. 411 p. [This book provides the basics of radiative heat exchange in the atmosphere]

Liu B.Y., Jordan R. C. (1960). The interrelationship and characteristic distribution of direct, diffuse and total solar radiation. *Solar Energy*, **4**: 1-4. [It proposes an estimation approach to estimate the relative amounts of direct and diffuse solar radiation in a statistically significant manner]

Milanković V. (1995). Milutin Milanković (1879-1958), From his autobiography with comments by his son, Vasko and a preface by André Berger, European Geophysical Society, Katlenburg-Lindau, Germany. [Provides explanations about the astronomic impacts on the solar radiation]

Monteith J. L. (1962). Attenuation of solar radiation: a climatological study. *Q. Jour. Met. Soc.* **88**, 508-521. [Daily totals of direct and diffuse radiation transmitted by a cloudless atmosphere are calculated from the absorption and scattering coefficients]

Monteith J.L., Unsworth M. H. (1990). *Principles of Environmental Physics* (London: Edward Arnold). [It provides information about the interactions between plants and animals and their environments]

Muneer T. (2004). *Solar Radiation and Daylight Models*. Elsevier Butterworth-Heinemann, Oxford, 339 pp. [This book includes many numerical techniques for calculating the distribution of radiation on and within buildings]

Ohta T. (1979). *Solar-Hydrogen Energy Systems*. Pergamon Press. [This book gives a detailed account on the new energy technology with emphasis on the hydrogen energy]

Planck M. (1901). "On the Law of Distribution of Energy in the Normal Spectrum". *Annalen der Physik*, vol. 4, p. 553 ff. [Presents the theoretical basis of radiation energy distribution]

Power H.C. (2001). Estimating Clear Sky Beam Irradiation from Sunshine Duration. *Solar Energy*, **71**: 217-224. [The presented analysis has utility in turbidity studies and solar applications, such as the performance prediction of solar energy systems, where the average daily clear-sky beam irradiation needs to be known]

Richards J.A., Jia, X. (2006). *Remote Sensing Digital Image Analysis. An Introduction*. Springer, Heidelberg, New York, 432 pp. [This work provides an extensive exposition of fundamentals and methodologies employed in image processing]

Rietveld M. R. (1978) A new method for estimating the regression coefficients in the formula relating solar radiation to sunshine. *Agric. Met.* **19**, 243-252. [This paper relates the linear solar radiation estimation model parameters to the annual fraction of sunshine duration]

Sabbagh J.A., Saying A.A.M., El-Salam E.M.A. (1977). Estimation of the total solar radiation from meteorological data. *Solar Energy*, **19**: 307-311. [This paper takes into consideration sunshine duration, relative, humidity max. temperature, latitude, altitude and location in solar radiation estimation]

Sayigh A.A.M. (1977). Solar energy availability prediction from climatological data, in Solar Energy Engineering, pp. 61-81, Academic Press, New York. [The total and spectral solar irradiance is considered along with a solar energy availability prediction from climatological data, heat transfer for solar energy utilization, liquid flat plate collectors, convective heat transfer effects within Honeycomb structures for flat plate solar collectors, solar air heaters and their applications, concentrating collectors, a solar pond, and solar furnaces.]

Suehrcke H. (2000). On the relationship between duration of sunshine and solar radiation on the earth's surface: Angström's equation revisited. *Solar Energy*, **68**: 417-425. [The paper presents a relationship between the relative sunshine duration and solar irradiation on the earth's surface. Following a review of the literature on Ångström's equation and the properties of instantaneous solar radiation]

Suehrcke H., McCormick P.G. (1992). A performance prediction method for solar energy systems. *Solar Energy*, **48**: 169-175. [The paper presents a relationship between the relative sunshine duration and solar irradiation on the earth's surface]

Suleiman S.Sh. (1985). Dependence of solar radiation on local geographical factors, *Gehotekhnika* **21**, 68. [This paper explains the global irradiation in terms of the sunshine duration and the geographical location]

Spencer J.W. (1972). Fourier series representation of the position of the Sun. *Search*, **2**: 172. [It is desirable to have the distance and the Earth's eccentricity in mathematical forms for simple calculations. Although a number of such forms are available at varying complexities, it is better to have simple and manageable expressions]

Şen Z. (2008). Solar Energy Fundamentals and Modeling Techniques. Atmosphere, Environment, Climate Change and Renewable Energy. Springer-Verlag, 276 pp. [This book explains solar energy basics and linear as well as non-linear modeling techniques of solar irradiation]

Şen Z. (2001). Angström equation parameter estimation by unrestricted method. *Solar Energy*, **71**: 95–107. [The use of unrestricted model is recommended for solar irradiation parameter estimations instead of regression technique]

Şen Z. Şahin A.D. (2000). Solar irradiation polygon concept and application in Turkey. *Solar Energy*, **68**:.57-68. [This paper presents a solar irradiance polygon concept for evaluating both qualitatively and quantitatively the within year variations in the solar energy variables]

Şahin A., Şen Z. (1998) Statistical analysis of the Angström formula coefficients and application for Turkey. *Solar Energy* **62**, 29-38. [A simple substitution method is proposed for the dynamic estimation of Angström's coefficients which play a significant role in the relationship between the global radiation and the sunshine duration]

Thevenard D., Leng G., Martel S. (2000). The RETScreen model for assessing potential PV projects. In Proceedings of the 28<sup>th</sup> IEEE Photovoltaic Specialists Conference, Sept. 15-22, Anchorage, AK, USA, 1626-1629. [The RETScreen(R) software was developed to assist in the preliminary assessment of potential renewable energy projects]

Tovar-Pescador J. (2008). Modeling the Statistical Properties of Solar Radiation and Proposal of a Technique Basedon Boltzmann Statistics. In *Modeling Solar Radiation at the Earth Surface*, Editor. Badescu, V., [This chapter is concerned with research in the field of the modeling of the statistical properties of the instantaneous values of solar radiation]

Tsur Y., Zemel A. (1996). Accounting for global warming risks: resource management under event uncertainty. *J. Econ. Dynam. Control*, **20**: 1289. [Optimal management of atmospheric pollution is discussed with a special emphasis on the uncertainty concerning the occurrence of undesirable events associated with the greenhouse effect]

Tsur Y., Zemel A. (2000). Long-term perspective on the development of solar energy. *Solar Energy*, **68**, No. 5, 379-392. [Dynamic optimization methods are used to analyze the development of solar technologies in light of the increasing scarcity and environmental pollution associated with fossil fuel combustion]

Turner R.E., Spencer M.M. (1972). Atmospheric model for correction of spacecraft data. In Proceedings of the eighth International Symposium on Remote Sensing of the Environment, II. Michigan, Ann Arbor; 895–934. [It deals with description of a radiative transfer model which has been used to correct Apollo photographic imagery for degradation arising from atmospheric scattering]

Veziroğlu T.N. (1995). International Center for Hydrogen Energy Technologies. Feasibility Study. Clean Energy Research Institute, University of Miami, Coral Gables, 42 pp. [This report exposes a comparative feasibility study of renewable energy sources by taking into consideration hydrogen energy possibilities]

Wynn-Williams C.G., Becklin E.E., Neugebauer G. (1972). Infra-red sources in the H II region W<sub>3</sub>, Mon. Not. R. Astron. Soc. (UK) 160 (1972) 1-14. [It shows that diffuse radiation vary only slightly from slope to slope within a small area and the variations can be linked to slope gradient]

Woolf H. M. (1968). On the Computation of Solar Evaluation Angles and the Determination of Sunrise and Sunset Times, National Aeronautics and Space Administration Report NASA TM-X -164, September. [This paper gives the difference between mean solar time and solar time]

## **Biographical Sketch**

**Prof. Dr. Zekai Şen,** He has obtained B. Sc. and M. Sc Degrees from Technical University of Istanbul, Civil Engineering Faculty, Department of Reinforced Concrete in 1972. His further post-graduate studies were carried out at the University of London, Imperial College of Science and Technology. He was granted Diploma of Imperial College (DIC) in 1972, M. Sc. in Engineering Hydrology in 1973 and Ph. D. in stochastic hydrology in 1974. He worked in different countries such as England, Norway, Saudi Arabia and Turkey. He worked in different faculties such as the faculty of Earth Sciences, Hydrogeology Department; Faculty of Astronautics and Aeronautics, Meteorology Department. His main interests are hydrology, water resources, hydrogeology, hydrometeorology, hydraulics, science philosophy and history. He has published about 300 scientific papers in almost 50 different international top journals on various following topics.

Water Sciences; Renewable Energy; Hydrology; Hydraulic; Earth Sciences; Hydrogeology; Rock Mechanics; Engineering Geology; Atmospheric Sciences; New and Renewable Energy Sources;

Hydrometeorology; Climatology; Modeling of Air Pollution; Mathematical Statistical; Stochastic processes; Chaotic behaviors; Fractal Geometry; Geostatistics; Kriging Methods; Fuzzy Logic; Genetic Algorithms; Artificial Neural Network.

He has written many books in Turkish, one book in Arabic and English books are published in 1995 and 2008 by CRC Lewis Publishers with titles "Applied Hydrogeology for Scientists and Engineers" and "Wadi Hydrology", respectively; and another book in 2008 by Springer-Verlag with title "Solar Energy Fundamentals and Modelling Techniques (Atmosphere, Environment, Climate Change and Renewable Energy)". He has supervised many M. Sc. and Ph. D. degrees including about 10 international Ph. D. students from different disciplines and countries. He holds several national and international scientific prizes and the most recent one is given as a team work due to his contribution to "Nobel Peace Prize" through his works in IPCC 2007. Another two international books under publication are "Spatial Modeling in Earth Sciences", which will appear in May 2009 and "Fuzzy Logic and Hydrologic Modeling" in August 2009. He is currently working at the Technical University of Istanbul, Civil Engineering Faculty. He is also the president of Turkish Water Foundation.