AN ASSESSMENT OF THE VULNERABILITY TO EROSION OF THE COASTAL ZONE DUE TO A POTENTIAL RISE OF SEA LEVEL: THE CASE OF THE HELLENIC AEGEAN COAST

G. Alexandrakis, A. Karditsa, S. E. Poulos, G. Ghionis,

Faculty of Geology & Geoenvironment, Department of Geography & Climatology, National & Kapodistrian University of Athens, Greece Institute of Applied and Computational Mathematics, Foundation for Research and Technology, Hellas, Greece

N. A. Kampanis

Institute of Applied and Computational Mathematics, Foundation for Research and Technology, Hellas, Greece

Keywords: Sea-level rise, coastline stability, Aegean coast, Costal Vulnerability Index

Contents

- 1. Introduction
- 2. Coastal Vulnerability Index (CVI)
- 3. The Aegean Sea: Physicogeographic setting
- 4. Coastal Vulnerability of the Hellenic Aegean coast
- 4.1. Controlling Variables
- 4.1.1. Geomorphology
- 4.1.2. Shoreline Displacement (Erosion or Accretion)
- 4.1.3. Coastal Slope
- 4.1.4. Relative Sea Level Change
- 4.1.5. Offshore Wave Climate
- 4.1.6. Tidal Data and Sea-level Rise
- 4.2. Calculation of the CVI
- 5. Discussion and Conclusions
- Glossary
- Bibliography

Biographical Sketches

Summary

The global climatic change has significant repercussions on the natural environment, with obvious changes in the natural processes that have a severe socio-economic impact on the coastal zone, where a great number of human activities are concentrated.

The Coastal Vulnerability Index (CVI) is a relatively simple and functional method, developed to estimate the vulnerability to erosion (coastline retreat) of any coastal zone in relation to a future sea-level rise. This approach combines the "sensitivity" of the coastal zone to changes, like the set back of the coastline, with the ability of the coastal system to reach a new equilibrium in the new environmental conditions. The main idea of the CVI is to rank the vulnerability of the coastal zone aiming to identify coastal regions that are comparatively more vulnerable to sea-level changes. The variables that

are used for the calculation of the CVI fall in two categories: (i) the geological variables, concerning coastal geomorphology, historical coastline changes and regional coastal slope and (ii) the variables representing the marine processes, i.e. relative sea level rise, mean significant wave height and tidal range.

The present investigation examines the vulnerability of the Hellenic Aegean coastline to an expected sea level rise of up to ~40 cm by the year 2100, according to the latest (2007) IPCC (Intergovernmental Panel for the Climatic Change) scenario. Erosion problems have already appeared in the coastal zone of the Aegean Sea affecting approximately 28% of its length according to the report of the EUROSION (2001) program. The vulnerability index has been found to vary significantly along the coast of the Aegean Sea, depending on the local influence of each variable. Moreover, it seems that the geomorphological diversity of the Hellenic Aegean coastline and the difference in height of the incoming waves along the northern and southern Aegean coast play the major role in the development of the CVI values. If the sea-level rise trend of the last 5000 years (approximately 1mm/year) continues, the estimated CVI values indicate moderate to high vulnerability of the Hellenic Aegean Coast. The vulnerability becomes high for 60% of the Aegean coast and very high for the remaining 40%, if the predicted rise of >3.5 mm/year for the next 100 years according to the latest IPCC (2007) report, is adopted.

1. Introduction

One of the consequences of the global climatic change is the loss of coastal land, an area where the main human activities have been traditionally concentrated, due to a potential sea-level rise; on a global scale, the latter has been predicted to range from 38 cm up to 68 cm for the year 2100, according to the latest report by the IPCC (2007). This prospect has led the IPCC, since 1988, to define the term "vulnerability" as "the level in which the coastal system is influenced by the various factors that consist the climatic changes", aiming at the improvement of coastal zone management by developing strategies that will provide solutions to this problem. However, initial estimates of these repercussions were based mainly on the elevation of the coastal areas, not taking into account other factors, such as the coastal erosion, that will bring the coastal zone to a new equilibrium.

Coastal erosion is usually the result of a combination of factors, both natural and human-induced, that operate on different scales. The most important natural factors are: winds and storms, nearshore currents, relative sea level rise (the combination of vertical land movement and sea level change) and the slope of the coastal zone. Human-induced factors of coastal erosion include: coastal engineering, land claim, river basin regulation works (especially the construction of dams), dredging and vegetation clearing. The principal consequences of coastal erosion are: (1) loss of land with economic value; (2) destruction of natural coastal defences (usually dune systems), which, in turn, results in flooding of the hinterland and (3) undermining of artificial coastal defences that may also lead to increased flood risks.

Sea-level rise over the next century is expected to contribute significantly to physical changes along shorelines, enhancing coastal erosion, particularly of low-gradient coastal

zones lacking significant fluvial inputs. Even though it is widely believed that sea-level changes over the last century have contributed significantly to shoreline change and to the inundation of coastal land, it has been proved difficult to quantify this relationship. This is due to the wide range of processes that affect coastal areas, the frequency at which coastal changes occur and the closely coupled links between the sea-level rise and the other processes driving coastal change, such as: (i) sand availability in the coastal sediment transport system; (ii) large storms that could cause changes of the shoreline position that persist for weeks to a decade, or more, and (iii) complex interactions between nearshore sand bodies and the geological and hydrodynamic conditions of the coastal zone.

Various methods have been proposed over the years for the prediction of shoreline changes, such as the Bruun rule, extrapolation of shoreline displacement rates from historic charts, and simple inundation of a static topography. These methods are based on assumptions that are either difficult to validate or too simplistic to account for the complex processes driving coastal change; thus, the ability of these methods to quantify the link between sea-level rise and shoreline change has been questioned by various authors.

A different approach for the assessment of shoreline changes due to a potential sea level rise is the Coastal Vulnerability Index, which uses the physical characteristics of the coastal system to classify the potential effects of sea-level rise on open coasts. This approach combines the coastal system's susceptibility to change with its natural ability to adapt to changing environmental conditions, yielding a quantitative, although relative, estimate of the shoreline's natural vulnerability to sea-level rise. The method has already been applied in the U.S.A., Canada and elsewhere and is presently used by the U.S. National Park Service as a planning tool for coastal park units. This index, without being a predictive tool of the future position of the coastline, provides a rank-based vulnerability assessment, permitting a comparative classification of the various coastal stretches, which allows scientists and decision makers to identify portions of the coast that are at a higher risk.

2. Coastal Vulnerability Index (CVI)

The CVI includes six variables, which are related in a quantifiable manner that expresses the relative vulnerability of the coast to physical changes due to a future sealevel rise. CVI variables can be classified in two categories: (i) the geological variables (coastal geomorphology, historical coastline changes, regional coastal slope); and (ii) the variables that represent natural processes (sea level rise, mean significant wave height, tidal range). The coastal geomorphology variable (a) expresses the relative erodibility of different landform types. The shoreline erosion/accretion rate variable (b) expresses the trend of the coastal change. The regional coastal slope variable (c) quantifies the relative vulnerability to inundation and the potential rapidity of shoreline retreat, as low-sloping coastal regions should retreat faster than steeper regions. The relative sea-level change variable (d) includes both eustatic sea-level rise and regional sea-level rise due to isostatic and tectonic adjustments of the land surface. The mean significant wave height variable (e) is used as a proxy for wave energy, which drives the coastal sediment budget (e.g. coastal erosion, sediment transport). Finally, the tidal range variable (f) expresses the contribution of tides to coastal erosion vulnerability.

The six variables are ranked in five categories of vulnerability (see Table 1). The CVI is calculated as the square root of the product of the ranked variables divided by the total number of variables (eq. 1).

$$CVI = \sqrt{\frac{a*b*c*d*e*f}{6}} \tag{1}$$

The calculated CVI values are ranked into five categories, in consistency to variable ranking, to highlight the different levels of vulnerability.

VARIABLES	CATEGORIES				
	1	2	3	4	5
Geomorphology	Rocky,	Medium	Low cliffs,	Cobble Beaches,	Barrier
	cliffed	cliffs,	alluvial plains	Lagoon	beaches,
	coasts	indented			beaches,
		coasts			deltas
Shoreline Erosion	>2.0	from 1.0 to	from -1.0 to	from -2.0 to -1.0	<-2.0
/ Accretion rate		2.0	1.0		
(%)					
Coastal Slope	12	12 - 9	9 - 6	6 - 3	<3
(%)					
Relative Sea-	<1.8	1.8 - 2.5	2.5 - 3.0	3.0 - 3.4	> 3.4
Level (mm/a) *					
Mean Wave	< 0.55	0.55 - 0.8	0.85 - 1.05	1.05 - 1.25	>1.25
Height (m)					
Mean Tide Range	>6.0	4.0 - 6.0	2.0 - 4.0	1.0 - 2.0	<1.0
(m)					
CVI	Very Low	Low	Moderate	High	Very High

(*) Positive values indicate accretion, negative values indicate erosion

Table 1. Ranges for vulnerability ranking of variables.

3. The Aegean Sea: Physicogeographic setting.

The Aegean Sea constitutes the NE part of the Mediterranean basin (Fig. 1), covering an area of approximately $160 \ 10^3 \ \text{km}^2$. To the northeast, it is connected to the Sea of Marmara through the Straits of Dardanelles (62 km long, 0.45-7.4 km wide and of an average depth of 55 m), which is then connected to the Black Sea through the Bosporus Strait.

The length of the Aegean (Hellenic) coastline, which includes the islands of the Aegean Sea and the north coast of Crete, is 960.5 km. The Hellenic coastline includes various landforms, which are predominantly rocky coasts, alluvial (including deltaic) plains, beach zones (mainly pocket beaches) and a small percentage of artificial beaches.

The climate in the Aegean Sea is of the "Mediterranean" type with four distinct seasons. Furthermore, from November to March, the climate is cool and rainy, while from May to September it is hot and rather dry. The annual variation of the wind field is dominated by the persistence of northerly winds, which present a double maximum: the first during the winter period (Dec-Feb) and the second (also known as the "Etesians") during the summer period (especially July and August).

Astronomical tides are of the order of a few tens of centimetres. The wave climate is primarily wind-driven with average offshore wave heights <1.5 m, which may exceed 5 m during storms.

The Aegean coastal zone is of great socio-economic importance, as it accommodates about 1/3 of the population of Greece within a coastal strip of a few kilometres from the coastline, the majority of the industrial activity (>85%), including tourism, while the coastal plains (including deltas) form most of the fertile agricultural land of Greece. Hence, coastal zone evolution and integrated coastal zone management schemes incorporating the potential impact of a future and accelerating sea level rise are of great importance for Greece, as to the other Mediterranean countries.

4. Coastal Vulnerability of the Hellenic Aegean Coast.

4.1. Controlling Variables

The six variables controlling the CVI are determined and assessed on the basis of existing information (e.g. EUROSION, CORINNE programs), which are combined and interrelated spatially. Besides, for the needs of the present investigation, the Hellenic Aegean Coast has been divided into 9 sub-regions, according to administrative peripheries.

4.1.1. Geomorphology

The geomorphological ranking is based upon the classification of the EUROSION project (2001), according to which the following four coastal types have been recognized along the Hellenic coast (see Figure 1); these are:

- 1. Rocky coasts and/or cliffs made of hard rocks (low level of erosion), sometimes with a rock platform.
- 2. Cliffs consisting of conglomerates and/or soft-rock (e.g. chalk), which are subject to low level of erosion, with pocket beaches (<200 m long), not localized on the segment.
- 3. Beach zones including small beaches (200 to 1000 m long) separated usually by rocky capes (<200 m long), extensive beaches (>1 km long), often with strands of coarse sediment (gravel or pebbles), extensive beaches (>1 km long) with strands of fine to coarse sand. In addition, coastlines of soft non-cohesive sediments e.g. barriers, spits, tombolos are occasionally included together with artificial and nourished beaches.
- 4. Muddy coasts, represented by strands of muddy sediments, associated with deltaic deposits.

ENVIRONMENTAL SYSTEMS - Vol. III - An Assessment of the Vulnerability to Erosion of the Coastal Zone Due to a Potential Rise of Sea Level: The Case of the Hellenic Aegean Coast - G. Alexandrakis, A. Karditsa, S. Poulos, G. Ghionis and N.A. Kampanis

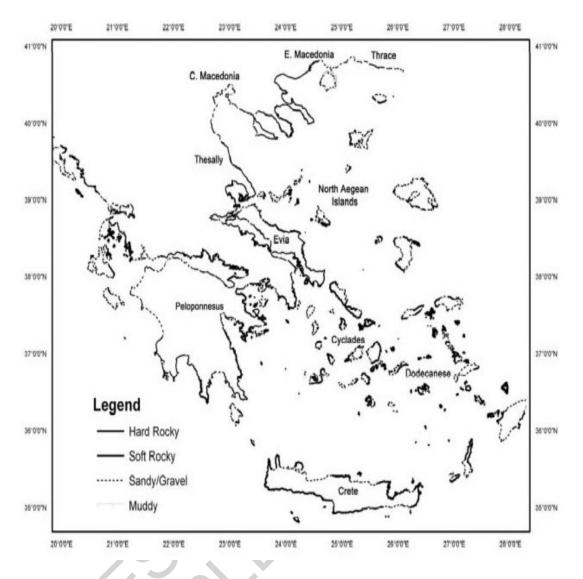


Figure 1. Major coastal types along the Hellenic coast (modified from EUROSION, 2001).

4.1.2. Shoreline Displacement (Erosion or Accretion)

The stability of the coastline position of coastal areas with elevation less than 5 m above mean sea level has been assessed during the EUROSION project (2001) and is presented schematically in Figure 2.

The percentage of the coastal zone that is under retreat is about 6.1% for Thrace and East Macedonia, 10.3% for Central Macedonia, 2.3% for Thessaly, 14.7% for the North Aegean Islands, 10.8% for Attica, 25.9% for the Cyclades and the Dodecanese islands, 3.8% for Peloponnesus and 6.1% for the northern coast of Crete.

The higher percentages are associated with the increased presence of beach zones and low-lying coastal (including deltaic) plains.

ENVIRONMENTAL SYSTEMS - Vol. III - An Assessment of the Vulnerability to Erosion of the Coastal Zone Due to a Potential Rise of Sea Level: The Case of the Hellenic Aegean Coast - G. Alexandrakis, A. Karditsa, S. Poulos, G. Ghionis and N.A. Kampanis

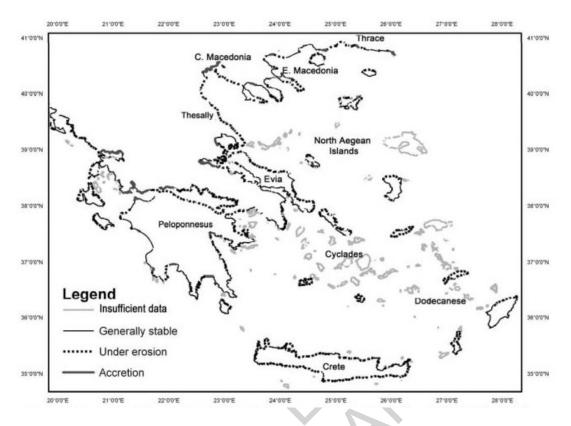


Figure 2. Current evolutionary trends of the Hellenic coastline (modified, from EUROSION, 2001).

4.1.3. Coastal Slope

The distance between the shoreline and the 5 m elevation contour line (Figure 3) was used to estimate the slope of the coastal zone for each coastal type in every sub-region. In the regions of Thrace and Eastern Macedonia, the major river deltas form coastlines with low or very low slope (<6%), which are ranked as highly vulnerable areas; they represent 72% of the total coastline length of these regions. Another 13% of the coasts have medium slopes (6-9%), 10% have high slopes (9-12%) and the rest 4% are high-cliffed coasts having very high slopes. Forty-five percent of the coasts of Central Macedonia have very low (<3%) and low (3-6%) slopes, 53% have high (9-12%) and very high (>12%) slopes, while only 2% of the coastline has medium slopes. Thessaly has very high slopes in 17% of its coastal zone, while 17% and 18% are high and medium sloping coasts, respectively; thirty-nine percent are coasts of low slope (3-6%) and 9% are very low-sloping coasts (e.g. the R. Pinios delta). Peloponnesus has mainly coastal areas with very high slopes (44% of the coastline), 25% are medium slopes coasts, with the remaining 31% being coasts with low and very low slopes.

The island of Evia has mainly (45%) low cliff coasts with medium slopes (6%-9%) and a large percentage (31%) of hard rocky cliffs with very high slopes, while only the 15% are cobble and sandy beaches with low and very low slopes. In the case of the North Aegean Islands, 64% of their coastline consists mainly of pocket beaches with low slopes, while the other 36% of the coastline are hard rocky cliffs with high and very high slopes. Similarly, 51% of the coastline of the Cyclades and the Dodecanese Islands

are low-cliffed coasts with slopes 6-9%, while the 46% represent pocket beaches with low slopes. In Crete, the percentage of the coastline that has high and very high slopes is almost equal to that of low and very low slopes; the former are related to cliffed coastal areas and the latter with extensive beach zones.

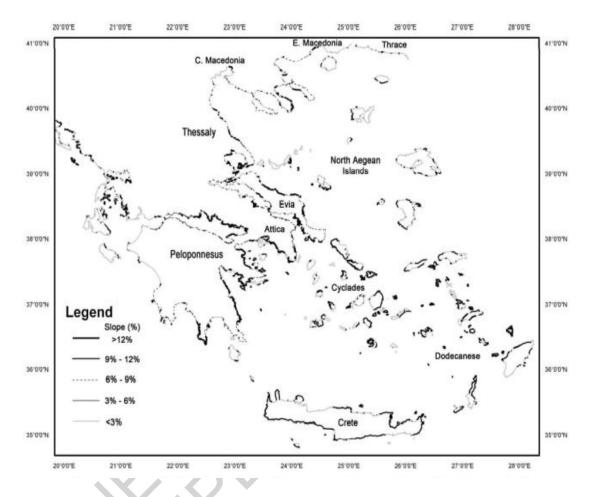


Figure 3. Coastal slope variation along the Hellenic coastline (modified, from EUROSION, 2001).

TO ACCESS ALL THE **21 PAGES** OF THIS CHAPTER, Visit: <u>http://www.eolss.net/Eolss-sampleAllChapter.aspx</u>

Bibliography

Bindoff, N.L., J. Willebrand, V. Artale, A, Cazenave, J. Gregory, S. Gulev, K. Hanawa, Le Quéré, S. Levitus, Y. Nojiri, C.K. Shum, L.D.Talley and A. Unnikrishnan, (2007), Observations; oceanic climate change and sea level, *in* Solomon, S., D. Qin, M. Manning, Z. Chen, M. Marquis, K.B. Avery, M. Tignor

and H.L. Miller, eds., Climate Change 2007: The Physical Science Basis, Contribution of Working Group I to the Fourth Assessment Report of the Intergovernmental Panel on Climate, Cambridge University Press, Cambridge, United Kingdom and New York, N.Y., USA.

Bird, E.C.F, (1995), Present and future sea level; the effects of predicted global changes, in, D. Eisma, ed., Climate Change: Impact on Coastal Habitation, Lewis Publishers, Boca Raton, p. 29-56[Scientific article where various methods for shoreline change prediction were questioned]

Bruun, P., (1962), Sea-level rise as a cause of shore erosion: Proceedings, American Society of Civil Engineers, *Journal of Waterways Harbors Division*, v. 88, p. 117-130[Scientific article where the Bruun rule for shoreline change prediction is proposed].

Carter, R.W.G., and Woodroffe, C.D., (1994), Coastal evolution; late Quaternary shoreline morphodynamics: Cambridge, Cambridge University Press, 517 p. [Scientific article where links between the sea-level rise and the other processes driving coastal change system are examined]

CERC, (1984). Shore protection Manual, U.S. Army Corps of Engineers Coastal Engineering Research Center, Washington D.C.

Cooper, J.A.G. and Pilkey, O.H., (2004), Sea-level rise and shoreline retreat; time to abandon the Bruun Rule: *Global and Planetary Change*, v. 43, p. 157-171. [Scientific article where the use of the Bruun rule for shoreline change prediction were questioned]

Cowell, P.J., Roy, P.S., and Jones, (1992), Shoreface translation model; computer simulation of coastalsand-body response to sea level rise: *Mathematics and Computers in Simulation*, v. 33, p. 603-608. [Scientific article where the Shoreface Translation Model shore evolution model is presented].

Diez, P.G., Perillo, G.M.E., and Picolo, M.C., (2007), Vulnerability to seal-level rise on the coast of the Buenos Aires Province: *Journal of Coastal Research*, v. 23, p. 119-126. [Scientific article for the assessment of coastal vulnerability for the coast of the Buenos Aires Province where the CVI was used]

EUROSION, (2001), "Coastal erosion – Evaluation of the need for action" Directorate General Environment, European Commission [research program for the erosion in Europe]

Fouache E., Sibella P. and Dalongeville R., (2005), Harbours and Holocene variations of the shoreline between Andriake and Alanya (Turkey), *Méditerranée* 1 (2), pp. 87–94. [Scientific article where the rate of a relative sea level rise for the Aegean Sea is presented]

Hellenic Navy Hydrographic Service (HNHS), (2005). Tidal data elements of Greek Ports, Athens, 94pp (in Greek). [Guide with sea level data from the Greek Ports collected from the Hellenic navy stations]

Honeycutt, M.G., Crowell, M., Douglas, B.C., (2001). Shoreline-position forecasting: Impact of storms, rate-calculation methodologies, and temporal scales. *Journal of Coastal Research*, 17 (3), pp. 721-730. [Scientific article where the link between storm events and shoreline evolution is examined].

Honeycutt, M.R., and Krantz, D.E., (2003), Influence of geologic framework on spatial variability in long-term shoreline change, Cape Henlopen to Rehoboth Beach, Delaware: *Journal of Coastal Research*, SI 38, p. 147-167[Scientific article where the complex interactions between nearshore sand bodies and the geology of the coastal zone are examined].

Intergovernmental Panel on Climate Change, (2001), Climate change 2001; The scientific basis, contribution of Working Group I to the third assessment report of the Intergovernmental Panel on Climate Change: Cambridge, England, Cambridge University Press, 944 p.

Intergovernmental Panel on Climate Change, (2007), Climate Change 2007; The physical science basis, Contribution of Working Group I to the fourth assessment report of the Intergovernmental Panel on Climate Change: Cambridge University Press, Cambridge, United Kingdom and New York, N.Y., USA

Gornitz, V., and White, T. W., (1992), A coastal hazards database for the U.S. East Coast.: ORNL/CDIAC-45, NDP-043A, Oak Ridge National Laboratory, Oak Ridge, Tenn.[Scientific article that presents the Coastal Vulnerability Index (CVI)]

Kambouroglou, E., Maroukian, H. and Sampson, A., (1988): "Coastal Evolution and Archaeology North and South of Khalkis (Euboea) in the last 5000 years" in A. Raban, ed., Archaeology of Coastal Changes (:) Proceedings of the First International Symposium ``Cities on the Sea -- Past and Present" (BAR

International Series 404, Pub. No. 2, Oxford). [Scientific article where the past sea level rise rates where estimated using archaeological data]

Lambeck K., (1996), Sea-level change and shore-line evolution in Aegean Greece since Upper Palaeolithic time, *Antiquity* 70 (269), pp. 588–611. [Scientific article where the past sea level rise rates where estimated using a glacio-hydro-isostatic model for the Aegean Sea]

Leatherman, S.P., (1990), Modelling shore response to sea-level rise on sedimentary coasts: *Progress in Physical Geography*, v. 14, no. 4, p. 447-464. [Scientific article where a method by extrapolation of historic shoreline change rates for shoreline change prediction is proposed]

Leatherman, S.P., Zhang, K., and Douglas, B.C., (2000a), Sea-level rise shown to drive costal erosion: EOS, Transactions of the American Geophysical Union, v. 81, p. 55-58. [Scientific article where various methods for shoreline change prediction were questioned]

Leatherman S.P., K. Zhang, B.C. Douglas, (2000b), Sea level rise shown to drive coastal erosion: A reply: EOS Transactions, v. 81 p. 437-441. [Scientific article where various methods for shoreline change prediction were questioned]

List, J.H., Farris, A.S., and Sullivan, C., (2006), Reversing storm hotspots on sandy beaches; spatial and temporal characteristics: *Marine Geology*, v. 226, p. 261-279. [Scientific article where the link between storm events and shoreline evolution is examined].

Luettich, R.A., Jr. and Westerink, J.J., (1995), Continental shelf scale convergence studies with barotropic tidal model, in D. Lynch and A. Davies, eds., Quantitative Skill Assessment for Coastal Ocean Models, Washington D.C.: *American Geophysical Union, Coastal and Estuarine Studies Series* 48, p. 349-371. [Scientific article where the Advanced Circulation Model (ADCIRC) shore evolution model is presented].

Miselis, J.L. and J.E. McNinch, (2006), Calculating shoreline erosion potential using nearshore stratigraphy and sediment volume, Outer Banks, North Carolina: *Journal of Geophysical Research*, 111, F02019. [Scientific article where the complex interactions between nearshore sand bodies and the geology of the coastal zone is examined].

Morton, R.A., (1994), Texas barriers, in R.A. Davis, ed., Geology of Holocene Barrier Island Systems: Springer-Verlag, New York, p. 75-114. [Scientific article where the link between storm events and shoreline evolution is examined].

Muhs, D.R., Wehmiller, J.F., Simmons, K.R., and York, L.L., (2004), Quaternary sea level history of the United States, *Developments in Quaternary Science*, v. 1, p. 147-183.[Scientific article where the impact of sea level rise to low gradient coastal zones is examined]

Najjar, R.G., Walker, H.A., Anderson, P.J., Barron, E.J., Brod, R.J., Gibson, J.R., Kennedy, V.S., Knight, C.G., Megonigal, J.P., O'Connor, R.E., Polsky, C.D., Psuty, N.P., Richards, B.A., Sorenson, L.G., Steele, E.M., Swanson, R.S., (2000), The potential impacts of climate change on the mid-Atlantic coastal region: *Climate Research*, v. 14, p. 219-233. [Scientific article where a method which uses static topography for shoreline change prediction is proposed]

National Research Council, (1987), Responding to changes in sea level; engineering implications: Washinton D.C., National Academy Press, 148 p. [Technical report where a method by extrapolation of historic shoreline change rates for shoreline change prediction is proposed]

Negris, P., (1903). Régression et transgression de la mer depuis l'époque glaciaire jusqu'à nos jours. *Revue universelle des Mines* 3, 249-281 (in French). [Scientific article where the past sea level rise rates where estimated using archaeological data]

Negris, P., 1904. Vestiges antiques submergés. *Athenische Mitteilungen* 29, 340-363 (in French). [Scientific article where the past sea level rise rates where estimated using archaeological data]

Pendleton, E.A., Williams, S.J., and Thieler, E.R., (2004a), Coastal vulnerability assessment of Assateague Island National Seashore (ASIS) to sea-level rise: U.S. Geological Survey Open-File Report 2004-1020. [Technical report for the assessment of coastal vulnerability for the Assateague Island National Seashore (ASIS) where the CVI was used]

Pendleton, E.A., Williams, S.J., and Thieler, E.R., (2004b), Coastal vulnerability assessment of Fire Island National Seashore (FIIS) to sea-level rise: U.S. Geological Survey Open-File Report 03-439.

Available at http://pubs.usgs.gov/of/2003/of03-439/.[Technical report for the assessment of coastal vulnerability for the Fire Island National Seashore (FIIS) where the CVI was used]

Pendleton, E.A., Thieler, E.R., and Williams, S.J., (2005), Coastal vulnerability assessment of Cape Hatteras National Seashore (CAHA) to sea-level rise: U.S. Geological Survey Open-File Report 2004-1064. Available at http://pubs.usgs.gov/of/2004/1064/. [Technical report for the assessment of coastal vulnerability for the Cape Hatteras National Seashore (CAHA) where the CVI was used]

Pirazzoli, P.A., (1991). World Atlas of Holocene Sea-level changes. *Elsevier Oceanography Series*, 58, Amsterdam, 300 pp. [Scientific article where the past sea level rise rates where estimated using tidal data]

Pilkey, O.H., Davis, T.W., (1987), An analysis of coastal recession models; North Carolina coast, in Nummedal, D., Pilkey, O.H., Howard, J.D., eds., Sea-Level Fluctuation and Coastal Evolution: Society of Economic Paleontologists and Mineralogists, p. 59-68. [Scientific article where various methods for shoreline change prediction were questioned]

Pilkey, O.H., Young, R.S., Riggs, S.R., Smith, A.W.S., Wu, H., and Pilkey, W.D., (1993), The concept of a shoreface profile of equilibrium: a critical review: *Journal of Coastal Research*, v. 9, p. 255-278[Scientific article where various methods for shoreline change prediction were questioned]

Pilkey, O.H., Young, R.S., and Bush, D.M., (2000), Comment on sea level rise shown to drive coastal erosion: *EOS Transactions*, v. 81, no. 38, p. 437-441. [Scientific article where various methods for shoreline change prediction were questioned]

Poulos S.E., (1998). Coastal zone: natural environment, socio-economic activities and human impact. *Geotechnical Scientific Issues*, 9(3), 104-109 (in Greek) [Scientific article where information about the socio-economic activities in the Aegean coastal zone were presented]

Poulos S.E., Drakopoulos P. and Collins M.B., (1997). Seasonal fluctuations in sea surface temperature, water budgets and circulation patterns in the Aegean Sea (eastern Mediterranean): an overview *Journal of Marine Systems*, 13(1-4): 225-244. [Scientific article where information for the physical geography and oceanography of the Aegean Sea were presented]

Poulos S.E., (1998). Coastal zone: natural environment, socio-economic activities and human impact. *Geotechnical Scientific Issues*, 9(3), 104-109 (in Greek) [Scientific article where information about the socio-economic activities in the Aegean coastal zone were presented]

Poulos, S.E., Ghionis G. & Maroukian H., 2008. Sea-level rise trends in the Attico-Cycladic region (Aegean Sea) during the last 5000 years. *Journal of Geomorphology* doi: 10.1016/j.geomorph.2007.05.022. [Scientific article where information about the trend of sea level rise for the Aegean Sea were presented]

Riggs, S.R., Cleary, W.J., and Snyder, S.W., (1995), Influence of inherited geologic framework upon barrier beach morphology and shoreface dynamics: *Marine Geology*, v. 126, p. 213-234[Scientific article where the complex interactions between nearshore sand bodies and the geology of the coastal zone is examined].

Riggs, S.R., and Ames, D.V., (2003), Drowning of North Carolina; Sea-Level Rise and Estuarine Dynamics: N.C. Sea Grant College Program, Raleigh, N.C., Pub. No. UNC-SG-03-04, 152 p. [Scientific article where the link between storm events and shoreline evolution is examined].

Sallenger, A., Morton, R., Fletcher, C., Thieler, R., and Howd, P., (2000), Discussion of sea level rise shown to drive coastal erosion by Leatherman and others, 2000: EOS, Transactions, American Geophysical Union. v. 81, no.38, p. 436-437. [Scientific article where various methods for shoreline change prediction were questioned]

Schupp, C.A., J.E. McNinch, and J.H. List, (2006) Shore-oblique bars, gravel outcrops and correlation to shoreline hotspots: *Marine Geology*, v. 233, p. 63-79. [Scientific article where the complex interactions between nearshore sand bodies and the geology of the coastal zone is examined].

Shaw, J., Taylor, R.B., Forbes, D.L., Ruz, M.-H., and Solomon, S., (1998), Sensitivity of the Canadian Coast to Sea-Level Rise: *Geological Survey of Canada Bulletin* 505, 114 p. [Scientific article for the assessment of coastal vulnerability for the Canadian Coast where the CVI was used]

Shchepetkin, A.F., J.C. McWilliams, (2005), The Regional Ocean Modelling System; A split-explicit, free-surface, topography-following coordinates ocean model: *Ocean Modelling*, v. 9, no. 4, p. 347-404, doi:10.1016/j.ocemod.2004.08.002 [Scientific article where the Regional Ocean Modelling System (ROMS) shore evolution model is presented].

Soukisian T., Hatsinaki M., Korres G., Papadopoulow A., Kallos G., Anadranistakis E., (2007). Wind and Wave Atlas of the Hellenic Seas, Hellenic Centre for Marine Research Publ., 300 pp. [Atlas were wind and wave data for the Aegean Sea from the Poseidon programme are presented]

Stolper, D., List, J.H., and Thieler, E.R., (2005), Simulating the evolution of coastal morphology and stratigraphy with a new morphological-behaviour model (GEOMBEST): Marine Geology, v. 218, p. 17-36. [Scientific article where the Geomorphic Model of Barrier, Estuarine, and Shoreface Translations (GEOMBEST) shore evolution model is presented].

Titus, J.G. and Richman, C., (2001), Maps of lands vulnerable to sea level rise; Modeled elevations along the U.S. Atlantic and Gulf coasts: Climate Research, v. 18, p. 205-228[Scientific article where a method which uses static topography for shoreline change prediction is proposed]

Thieler, E. R. and Hammar-Klose, E., (1999), National assessment of coastal vulnerability to future sealevel rise--Preliminary results for U.S. Atlantic Coast: U.S. Geological Survey Open-File Report 99-593. [Technical report for the assessment of coastal vulnerability for the U.S. Atlantic Coast where the CVI was used]

Thieler, E.R., and Hammar-Klose, E.S., (2000a), National assessment of coastal vulnerability to sea level rise; Preliminary results for the U.S. Gulf of Mexico Coast: U.S. Geological Survey Open-File Report 00-179, 1 map sheet. [Technical report for the assessment of coastal vulnerability for the U.S. Gulf of Mexico Coast where the CVI was used]

Thieler, E.R., and Hammar-Klose, E.S., (2000b), National assessment of coastal vulnerability to sea level rise: Preliminary results for the U.S. Pacific Coast. U.S. Geological Survey Open-File Report 00-178, 1 map sheet. [Technical report for the assessment of coastal vulnerability for the U.S. Pacific Coast. where the CVI was used]

Thieler, E.R., Pilkey, O.H., Young, R.S., Bush, D.M., and Chai, F., (2000), The use of mathematical models to predict beach behavior for coastal engineering: A critical review: Journal of Coastal Research, no. 16, v. 1, p. 48-70. [Scientific article where various methods for shoreline change prediction were questioned]

Thieler, E.R., Williams, S.J., and Beavers, R., (2002), Vulnerability of U.S. national parks to sea level rise and coastal changes: U.S. Geological Survey Fact Sheet FS-095-02, 2 p. [Technical report for the assessment of coastal vulnerability for the U.S. national parks. where the CVI was used]

Tsimplis M.N. and Spencer N.E., (1997), Collection and analysis of monthly mean sea level data in the Mediterranean and the Black Sea. *Journal of Coastal Research* 13, pp. 534–544. [Scientific article where information for the tides in the Aegean Sea were presented]

Tsimplis, M. (2005) The wave climate of the Aegean Sea: the tidal signal. In, Papathanassiou, E. and Zenetos, A. (eds.) *State of the Hellenic marine environment*. Athens, Greece, HCMR Publications, 71-73. [Scientific article where information for the tides in the Aegean Sea were presented]

Van Andel T.H, Zangger E. and Demitrack A., (1990), Land use and soil erosion in prehistoric and historical Greece, *Journal of Field Archaeology* 17 (1990), pp. 379–396. [Scientific article where the past sea level rise rates where estimated using a global eustatic model]

Vitousek, S., Fletcher, C.H., Merrifield, M.A., Pawlak, G., and Storlazzi, C.D., (2007), Model scenarios of shoreline change at Kaanapali Beach, Maui: seasonal and extreme events, in, N.C. Kraus and J.D. Rosati, eds., Coastal Sediments '07: America Society of Civil Engineers, Reston, Virg., p. 1227-1240. [Scientific article where the Delft3D shore evolution model is presented].

Vouvalidis, K.G., Syrides, G.E. and Albanakis, K.S., (2005), Holocene morphology of the Thessaloniki Bay: Impact of sea level rise, *Zeitschrift für Geomorphologie N.F. Supplement* 137 (2005), pp. 147–158. [Scientific article where a sea level rise curve for the Thermaikos Gulf is presented]

Wells, J.T., (1995), Effects of sea level rise on coastal sedimentation and erosion, in D. Eisma, ed., Climate Change; Impact on Coastal Habitation: Lewis Publishers, Boca Raton, p. 29-56[Scientific article where various methods for shoreline change prediction were questioned]

Wright, L.D., (1995), Morphodynamics of inner continental shelves: CRC Press, Boca Raton, Florida, 241 p. [Scientific article where links between the sea-level rise and the other processes driving coastal change system is examined]

Zhang, K., Douglas, B.C., and Leatherman, S.P., (2002), Do storms cause long-term beach erosion along the U.S. east barrier coast: Journal of Geology v. 110, p. 493-502[Scientific article where the link between storm events and shoreline evolution is examined].

Zhang, K., Douglas, B.C., and Leatherman, S.P., (2004), Global warming and coastal erosion, Climatic Change, v. 64, no. 1-2, p. 41-58. [Scientific article where the link between Global warming and coastal erosion is examined]

Biographical Sketches

George Alexandrakis is a PhD student in the Faculty of Geology and Geoenvironment of the University of Athens. His thesis is entitled "The development of a beach vulnerability index (BVI) for the assessment of beach zone erosion in Greece". He completed his studies in the Department of Geology and Geoenvironment of the University of Athens in 2003, has an MSc in Oceanography from the School of Science of the University of Athens since 2006. At present he is working at the Foundation of Research and Technology – Hellas in Crete. His research interests include Coastal Geology, Dynamic Sedimentology, and seismic profiling. During his postgraduate studies he has involved in 4 research projects, while he has participated in 14 scientific papers, which were published in journals and presented in conferences.

Aikaterini Karditsa is a PhD student in the Faculty of Geology and Geoenvironment of the National and Kapodistrian University of Athens. Her thesis, which is entitled "Recent sedimentation processes in the inner continental shelf of the Alexandroupolis gulf (North East Aegean Sea)", is supported financially by the IKY State Scholarship Foundation. She completed her studies in the Department of Geology of the University of Patras in 2003 and her MSc in Oceanography from the School of Science of the University of Athens in 2006. She has participated in 4 research projects and in more than 12 scientific papers, published in journals and presented in conferences. She is currently working at the Foundation of Research and Technology – Hellas in Crete, having among her research interests Coastal Oceanography and Geomorphology, Sediment Dynamics and Remote Sensing.

Dr Serafim Poulos, is an Assistant Professor in the Faculty of Geology & Geoenvironment, of the University of Athens. He has a Diploma degree in Geology from the University of Athens (1985) and a PhD degree in Oceanography from the University of Wales (1989). He has research experience in coastal and shore zone geomorphology, fluvial/marine interaction processes, sediment dispersal and littoral sediment movement, physical characteristics of coastal waters, management and environmental protection of the marine and terrestrial coastal zone. He is an active member of 5 scientific associations and currently he is the delegate of the Hellenic Oceanographers' Association (HOA) in the European Federation for Marine Scientists (EFMS). He has more than 70 publications in International and Greek scientific journals (peer-reviewed) and conference proceedings. He has also participated in several national and international research projects i.e. EUMARSAND (EU project), GR-UK collaborative research program, POSEIDON, CINCS (EU project). He is currently acts as external collaborator to Foundation of Research and Technology IACM – Hellas in Crete.

Dr George Ghionis, is a member of the Marine Geology and Physical Oceanography Research Group of the University of Patras, a research associate of the Faculty of Geology & Geoenvironment of the University of Athens and a research associate of FORTH. He holds a Diploma degree in Earth Sciences from the University of Athens (1983), an MSc degree in Physical Geography from the University of Toronto (1986) and a PhD degree in Coastal Geomorphology from the University of Patras (2001). He has more than 20 years of professional and research experience in coastal geomorphology, nearshore morpho- and hydrodynamics, marine geological surveys for the laying of underwater power and telecommunication cables, remote sensing applications and environmental studies. He has designed and

developed instrumentation and methods for nearshore environmental measurements. He is an active member of 4 scientific and professional associations and has more than 25 publications in peer-reviewed international and Greek scientific journals and conference proceedings. He has participated in several national and international research projects, such as the GR-UK collaborative research program, PYTHAGORAS (post-doc research at the University of Athens) and BEACHMED (EU project).

Nikolaos A. Kampanis is a Senior Researcher at FORTH-IACM. He received his PhD in Numerical Analysis (1992), from the University of Crete. His research focuses on computational fluid dynamics (environmental, physiological and technological incompressible flows) and on computational wave propagation (underwater and atmospheric sound propagation). He participates in the ERCIM Environmental Modelling Group and he has organized Workshops of the group and other scientific associations. He participates in EU and national research and development projects. He has 25 journal papers, 1 special issue as editor, 2 book chapters, 1 book as editor, and several papers in conferences proceedings.