RIVER ECOSYSTEMS REHABILITATION

Verdonschot P.F.M.

ALTERRA, Wageningen, The Netherlands

Lapinska M.

University of Lodz, Department of Applied Ecology, Poland

Zalewski M.

International Centre for Ecology, Polish Academy of Sciences, and University of Lodz, Department of Applied Ecology, Poland.

Keywords: River ecosystem rehabilitation, restoration, mitigation, protection, management, watershed approach, physical and biological assessment.

Contents

- 1. Introduction.
- 2. Concepts in stream restoration ecology
- 2.1. The catchment as backbone in restoration
- 2.2. A catchment approach acts at different scales and includes hierarchy
- 2.3. Solutions
- 2.4. Assessment methods
- 2.5. Restoration potentials
- 2.6. Key factors
- 2.7. Human influences
- 3. Ecohydrology Concept—an approach for river restoration
- 3.1. The Concept of Intermediate Restoration
- 3.2. Application of the Model of Intermediate Restoration
- 3.3. Restoration to pristine conditions

Glossary

Bibliography

Biographical Sketches

Summary

Recently, physical stream rehabilitation/restoration in Europe has become a priority for local, regional, national and international authorities. The key to restoration is the understanding of the complex spatial and temporal interactions between physical, chemical and biological components on a whole catchment scale. The catchment comprises aspects of spatial and temporal scale and hierarchy. Thus, an effective decision support system should include the catchment approach in the restoration plan. Such a whole watershed approach can generate solutions which can be more effectively applied to sustainable management that includes water resources quality and quantity, and diversity and abundance of biota. The modern restoration approach should prioritize and reduce human impacts and develop management tools that increase system resilience to changing human impacts at local and global scales.

1. Introduction

After a very long period of adapting streams and rivers as well as their catchments to agricultural, domestic, drinking water and industrial needs amongst others, people became aware of the damage being caused by these alterations. In the Netherlands, only about 4% of the streams still have a natural morphology and a (more or less) natural hydrology. In Denmark only 2% is more or less natural and in Germany the respective value is between 2 and 5% (current results of the mapping of stream morphology in almost half of the country).

Environmental awareness, concern for the loss of stream and floodplain habitats and biodiversity provided the (political) route for stream rehabilitation and restoration. Recently, physical stream restoration has become a priority for local, regional, national and international authorities. Stream restoration is growing very fast in Europe. For example, in the Netherlands in 1991, 70 projects were performed, in 1993 this had risen to 170, and by 1998 it was up to 206, with a total cost of about 1.3 billion euro (Verdonschot and Nijboer, 2002). From the scientific and technical point of view, there are many possibilities for physical stream restoration, e.g. reforestation of the floodplain, restoration of meanders, removal of dams and bank fixation. New, innovative approaches include the adding of coarse woody debris, the removal of sediment deposits in floodplains (an approach described in) and various methods to combat the deep cutting of streams.

In order to make the proper choices in stream restoration, the complex spatial and temporal interactions between physical parameters, habitat diversity and biodiversity have to be understood. When a stream has been restored, the degree of success (increase in biodiversity) depends on the re-colonisation of the original (indicator) species. Whether these species will be able to re-colonise the restored stream depends on the distance to remaining populations, dispersal barriers between the remaining population and the restored stream, and the dispersal ability of the species. Establishment of an invasive or non-native species may also hinder re-colonisation, and biodiversity may in general be threatened by invasive species replacing the native ones.

2. Concepts in stream restoration ecology

The key to restoration is the understanding of the complex spatial and temporal interactions between physical, chemical and biological components. The success of restoration depends on steering the appropriate key factor(s). Which factor this is, differs for each stream and each site.

Like most ecosystems, lowland streams are composed of groups of interacting and interdependent parts (e.g. species, resources) linked to each other by the exchange of energy and matter. Linkage not only occurs between different parts in the transverse profile of a stream but also between upstream and downstream parts of a stream. For a long time, the longitudinal component of a stream was seen as a sequence of inter-linked zones or as a longitudinal continuum. But exchange of energy and matter is not limited to the stream itself. Hynes (1975) was the first to include the catchment. Stream ecosystems are considered to be complex because their functioning is not limited by the stream itself and the banks but it stretches out all over the catchment. Within the

catchment as a whole, streams are characterised by strong interactions between components, feedback loops, significant interdependencies in time and space, discontinuities, thresholds, and limits. To untangle this complexity, Ward (1989) introduced the concept of the four dimensional nature of stream ecosystems with a longitudinal, lateral, vertical and temporal component (Figure 1). In addition to this theory about dimensions, a second theory is important. Frissell *et al* (1986) ordered the controlling factors from catchment to stream habitat in a hierarchical space and time framework. Processes in streams are important at different scales. The organisms in a stream are dependent on habitat characteristics. These characteristics are in their turn dependent on morphology and hydrology of a stream. Morphology and hydrology depend on geomorphologic structure and climate in the catchment. Knowledge of this hierarchy allows us to infer the direction and magnitude of potential changes (alteration as well as restoration) due to human activities.

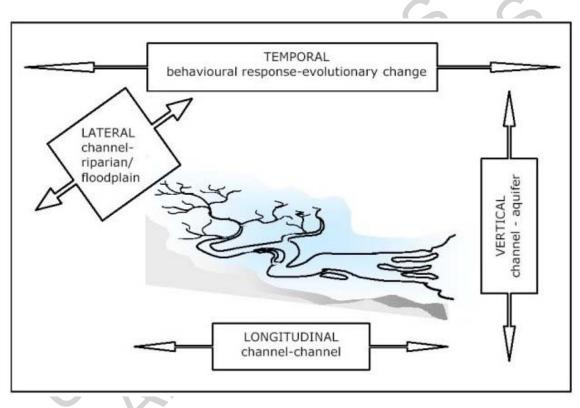


Figure. 1. The four-dimensional nature of river ecosystem (after Ward 1989, changed).

2.1. The catchment as backbone in restoration

Stream restoration can only become successful through an integrated catchment approach. The transport property of a stream is the most important process and directly depends on the catchment (spatial component). Because of the open character of the stream, it reflects the past and present structure and functioning of the whole catchment and thus includes the temporal component. Water that infiltrates in the catchment can have a long retention time before it enters the stream. In a catchment approach the longitudinal and transversal components also include the 'dry' floodplain and the (infiltration) areas at a higher altitude in the catchment. In fact, infiltration areas affect the stream water quality and land use in these areas influences, amongst others, transport of substances towards the stream. The deep groundwater flow, which connects infiltration areas to the streams, is important in lowland streams and differs in the different reaches. Upper courses often only receive subsurface and less deep flow; middle reaches can receive subsurface flow but are also often infiltrating, and lower reaches almost always receive deep, old groundwater. The water enters the stream in a more vertical direction as seepage. In conclusion, a stream is part of its catchment and cannot be studied without looking along all dimensions.

Large catchments are comprised of tributaries and their sub-catchments. Tributaries contain multiple stream reaches, each reach of which potentially includes different habitats, and these habitats each contain multiple microhabitats (Frissell *et al*, 1986). The multitude of processes that form stream systems exist within a hierarchical framework . The catchment comprises aspects of spatial and temporal scale and hierarchy (Figure 2). The temporal component is not always independent from the spatial ones and can be added to each of them.

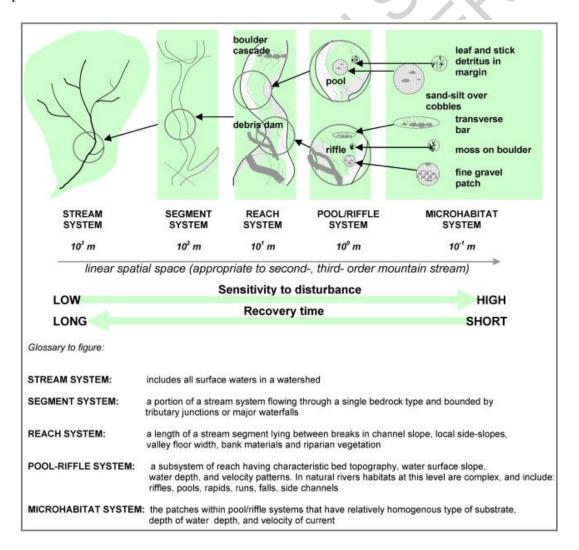


Figure. 2. Hierarchical organization of a stream system and its habitat subsystems (after Frissell *et al* 1986, changed).

The longitudinal component stretches out over the whole spatial area of the catchment. It more often concerns processes acting over a long-term period, such as deep groundwater flow and processes of longitudinal meandering. But there are also examples of shorter term processes like nutrient spiralling and fish migration. The longitudinal component can be related to a coarse spatial and a different temporal scales.

The lateral component interacts at the spatial scale of the flood plain and concerns processes like inundation and (sub-) surface runoff. These interactions more often act over a shorter time period. The lateral components also include the creation and evolution of oxbows or marshes; they act over a long term. Thus, the lateral component can be related to an intermediate spatial and again different temporal scale.

The vertical component includes the riparian zone or the wooded bank as well as the thin more or less oxygenated substrate layer on the stream bottom. Its interactions more often cover a short time period such as the exchange of gases between atmosphere and water column, the emergence and reproduction of adult insects in the overhanging trees or the (bio-)turbation of the stream bottom substrate. On the other hand the vertical component is highly influenced by processes that operate at a long temporal scale, such as erosion and deposition resulting from stream incision. The vertical component can be related to fine spatial and different temporal scales.

2.2. A catchment approach acts at different scales and includes hierarchy

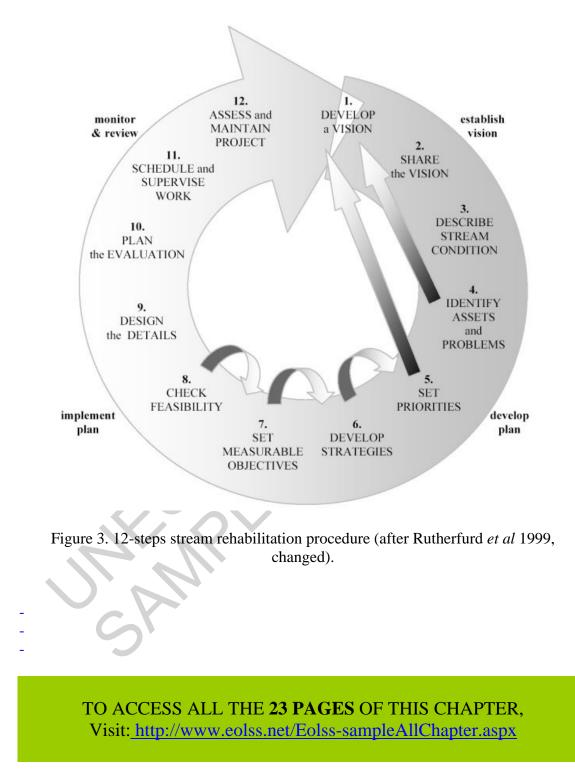
There is a hierarchy between the three components in space and time whereby the longitudinal component (coarser scale) bounds the range of ecological features of the lateral and vertical ones (finer scales), but also the vertical one (finer scales) affects the lateral and longitudinal components (coarser ones). Stream functioning acts at multiple spatial and temporal scales with 'top down' and 'bottom up' controls often termed dominance and feedback.

An integrated ecological approach in stream restoration should include more than one spatial scale (including at least one lower scale) and temporal scale (to include system dynamics) dependent on the objective which is addressed. Looking at stream functioning always should cover a fine, intermediate and coarse scale in space and time. Including the whole catchment in stream ecology and restoration of streams implies working in hierarchical order. It is no use to start at a small scale (certain habitat in a stream) if there are problems on the large scale (in the infiltration area of the catchment). In a catchment approach processes at different scales in the catchment varying from microhabitat to catchment are included.

2.3. Solutions

Stream managers need a simple decision support system to handle the ecological complexity for an effective restoration plan at a site. It provides the opportunity to go through the most important steps in stream restoration and to extract the factors in the catchment that should be tackled. Each site and each stream is different. But the approach in planning a successful restoration should be the same. Such decision support systems should be based on the theories of dimensions, scale and hierarchy and force a

water manager to include the catchment in the restoration plan. An example what should be considered in such a plan presents Figure. 3.



Bibliography

Adamek Z., Jurajda P. (2001). Stream habitat or water quality—what influences stronger fish and macrozoobenthos biodiversity? Ecohydrology and Hydrobiology 1(3): 305-311.

Anderson J.R. (1993). State of the Rivers Project. Report 1. Development and Validation of the Methodology. Department of Primary Industries, Queensland.

Barbour M.T., Gerritsen J., Snyder B.D. and Stribling J.B. (1999). Rapid bioassessment protocols for use in streams and wadeable rivers: periphyton, benthic macroinvertebrates and fish. Second edition. EPA 841-B-99-002. U.S. Environmental Protection Agency, Office of Water, Washington.

Boon P.J., Wilkinson J. and Martin J. (1998). The application of SERCON (System for Evaluating Rivers for Conservation) to a selection of rivers in Britain. Aquatic Conservation: Marine and Freshwater Ecosystems 8: 597-616.

Brierley G., Fryirs K. and Cohen T. (1996). Development of a generic geomorphic framework to assess catchment character. Part 1. A geomorphic approach to catchment characterisation. Working Paper 9603, Macquarie University, Graduate School of the Environment.

Chessman B. and Nancarrow J. (1999). Draft pressure-biota-habitat stream assessment. Report on Adelong Creek field trial. New South Wales Department of Land and Water Conservation, Sydney.

Costanza R., Wainger L., Folke C. and Maler K. (1993). Modeling complex ecological economic systems. BioScience 43: 545-555. [the paper describes interactions between stream components at the catchment scale]

Dunn H. (2000). Identifying and protecting rivers of high ecological value LWRRDC Occasional Paper No. 01/00.

Dussling U., Berg R., Klinger H., and Wolter C. (2004). Assessing the ecological status of river systems using fish assemblages. Ecological Status of Rivers – Fish Assemblages VIII-7.4. Handbuch Angewandte Limnologie 20: 1-84.

FAME CONSORTIUM. (2004). Manual for application of the European Fish Index – EFI. A fish-based method to assess the ecological status of European rivers in support of the Water Framework Directive. Version 1.1. January 2005, 81pp.

Frissell C.A., Liss W.J., Warren C.E. and Hurley M.D. (1986). A hierarchical approach to classifying stream habitat features: viewing streams in a watershed context. Environmental Management 10: 199-214.

Gregory S.V., Boyer K.L., and Gurnell A.M., editors. (2003). The Ecology and Management of Wood in World Rivers. American Fisheries Society, Symposium 37, Bethesda, Maryland, 431 pp. [this book synthesizes worldwide research on the ecology and management of wood in world rivers and its importance for river restoration]

Harper D.M. (1995). Building blocks for river conservation: The biological reality and practical value of habitats in British rivers. NRA - National River Authority, Leicester.

Hawkes H.A. (1975). River zonation and classification. In: B.A. Whitton, (ed.), River ecology. Studies in ecology, Univ. Calif. Press 2, pp. 312-374. [this paper describes river zonation and classification]

Hynes H.B.N. (1975). The stream and its valley. Verh. Int. Verein. Limnol. 19: 1-15. [one of the first papers describing the importance of the catchment for river system]

Illies J., and Botosaneanu L. (1963). Problèmes et méthodes de la classification et de la zonation écologique des eaux courantes, considerées surtout de point de vue faunistique. Mitt. Internat. Verein. Theoret. Angew. Limnol. 12: 1-57. [the fundamental paper describing river zonation]

Junk W.J.,Bailey B.P., and Sparks E.R. (1989). The flood pulse concept in river-floodplain systems. Can. Spec. Publ. Fish. Aquat. Sci. 106: 110-127. [this paper underlines the importance of the lateral dimension of river ecosystem for its functioning]

Karr J.R. (1981). Assessment of biotic integrity using fish communities. Fisheries (Bethesda) 6(6): 21-27.

Karr J.R. (1991). Biological integrity: a long-neglected aspect of water resource management. Ecological Applications 1: 66-84. [this paper focuses on biological integrity of river ecosystem]

Kern K. (1994). Grundlagen naturnaher Gewaessergestaltung.- Springer, Berlin. [this book presents an approach for physical sream restoration]

McMillan P.H. (1998). An integrated habitat assessment system (IHAS v2) for the rapid biological assessment of rivers and streams. Research Project number ENV-P-I-98132. Council for Scientific and Industrial Research (CSIR), Water Resources Management Programme, South Africa.

Montgomery D.R. (1999). Process domains and the river continuum. Journal of the American Water Resources Association 35: 397-410. [this paper describes pysical river habitat as a result of predictable geomorphic processes]

Naiman R.J. (ed.) (1992). Watershed Management. Balancing Sustainability and Environmental change. Springer-Verlag. 542 pp. [this book focuses on the role of watershed for river system functioning and management]

Naiman R.J., Decamps H., Fournier F. (1989). The role of land/inland water ecotones in landscape management and restoration a proposal for collaborative research. MAB. Digest 4, UNESCO, Paris. [this paper underlines the importance of lateral dimension of river ecosystem for their functioning and management]

Parson M., Thomas M., and Norris R. (2002). Australian River Assessment System: Review of Physical River Assessment Methods — A Biological Perspective. Monitoring River Health Initiative Technical Report Number 21, Environment Australia, 2002.

Phillips N., Bennett J. and Moulton D. (2001). Principles and tools for the protection of rivers, Queensland Environmental Protection Agency report for LWA.

Raven P.J., Fox P., Everard M., Holmes N.T.H. and Dawson F.H. (1997).River habitat survey: a new system for classifying rivers according to their habitat quality. In: Boon, P.J. and Howell, D.L. (eds) Freshwater Quality: Defining the Indefinable? The Stationery Office, Edinburgh, pp. 215-234.

Rutherfurd I.D., Jerie K. and Marsh N. (1999). A rehabilitation manual for Australian streams, vols 1& 2, Land and WaterResources Research and Development Corporation & CRC for Catchment Hydrology, Canberra.

Schiemer F. (2000). Fish as indicators for the assessment of the ecological integrity of large rivers. Hydrobiologia 422/423: 271-278.

Schmutz S., Kaufmann M., Vogel B., Jungwirth M., and Muhar S. (2000). A multi-level concept for fishbased, river-type-specific assessment of ecological integrity. Hydrobiologia 422/423: 279–289.

Simpson J.C. and Norris R.H. (2000). Biological assessment of river quality: development of AusRivAS models and outputs. In: Wright, J.F., Sutcliffe, D.W. and Furse, M.T. (eds) Assessing the biological quality of freshwaters. RIVPACS and other techniques. Freshwater Biological Association, Ambelside, pp. 125-142.

Southwood T.R.E. (1977). Habitat, the template for ecological strategies. J. Anim. Ecol. 46: 337-365. [a fundamental paper describing a habitat as the template for ecological strategies of organisms]

Stalnaker C.B. (1993). Fish habitat models in environmental assessments. In: S.G. Hildebrand and J.B. Cannon (eds) Environmental Analysis. The NEPA-Experience. CRC Press, Boca Raton. Fla., pp.140-162.

Stalnaker C.B., Lamb B.L., Henriksen J., Bovee K., and Bartholow J. (1995). The Instream Flow Incremental Methodology: A Primer for IFIM: Biological Report 29, 45 pp.

Stanford J.A., and Ward J.V. (1993). An ecosystem perspective of alluvial rivers: connectivity and the hyporheic corridor. J. North Am. Benthol. Soc. 12: 48-60. [this paper underlines the importance of the hyporheic zone of river ecosystem for its functioning]

Trihey E.W., and Stalnaker C.B. (1985). Evolution and application of instream flow methodologies to small hydropower development: An overview of the issues. In: F.W. Olson, R.G. White, and R.H. Hamre (eds). Proceedings of the symposium on small hydropower and fisheries. The American Fisheries Society. Denwer, Colorado, value of habitats in British rivers. NRA - National River Authority, Leicester, pp.176-183.

Water Framework Directive (WFD) EU. 2000. Directive of the European Parliament and of the Council 2000/60/EC Establishing a Framework for Community Action in the Field of Water Policy. Official Journal of the European Communities 22.12.2000 L 327/1.

Vannote R.L., Minshall G.W, Cummins K.W., Sedell J.R. and Cushing C.E. (1980). The River Continuum Concept. Can. J. Fish. Aquat. Sci. 37: 130-137. [the foundamental paper desribing river as the continuum]

Verdonschot P.F.M., and Nijboer R.C. (2002). Towards a decision support system for stream restoration. Hydrobiologia, 188 (in press). [this paper presents projects of physical stream restoration applied in Netherlands]

Verdonschot P.F.M., Driessen J.M.C., Mosterdijk H.G. and Schot J.A. (1998). The 5-S-Model, an integrated approach for stream rehabilitation. In: H.O. Hansen and B.L. Madsen, River Restoration '96, Session lectures proceedings. International Conference arranged by the European Centre for River Restoration: 36-44. National Environmental Research Institute, Denmark.

Ward J.V. (1989). The four-dimensional nature of lotic ecosystems. J. N. Am. Benthol. Soc. 8: 2-8.

Wright J.F., Furse M.T., and Armitage P.D. (1993). RIVPACS—a technique for evaluating the biological quality of rivers in the U.K. Water Research 3: 15-25.

UNEP-IETC, UNESCO IHP. (2002). Guidelines for the Integrated Management of the Watershed. Phytotechnology and Ecohydrology. M. Zalewski (ed.). UNEP, Division of Technology, Industry and Economics. Freshwater Management Series No.5., 188 pp. [the guidelines for modern, integrated watershed management with use of the phytotechnology and ecohydrology approaches]

UNESCO-IHP, UNEP-IETC. 2004. Integrated Watershed Management – Ecohydrology and Phytotechnology – Manual. M.Zalewski and I. Wagner-Lotkowska (eds). UNESCO-IHP, UNESCO-ROSTE, UNEP-DTIE-IETC, ICE-PAS, DAE UL, Venice, Osaka, Warsaw, Lodz, 208 pp. [the manual for integrated watershed management with use of the ecohydrology and phytotechnology approaches]

Zalewski M. (2000). Ecohydrology the scientific background to use ecosystem properties as management tool toward sustainability of freshwater resources (Guest editorial Ecol Eng 16:1-8) [this paper presents the Concept of Ecohydrology]

Zalewski M. and Harper D.M. (eds.) (2001). Ecohydrology & Hydrobiology 1, No 1-2, 270 pp. [papers in this journal underline the importance of land/water ecotones for river functioning and fish communities]

Zalewski M., Bis B., Lapinska M., Frankiewicz P., and Puchalski W. (1998). The importance of the riparian ecotone and river hydraulics for sustainable basin-scale restoration scenarios. Aquatic Conservation: Marine and Freshwater Ecosystems 8: 287-307. [this paper postulates the importance of the riverine riparian ecotones and river hydraulics for sustainable basin-scale restoration scenarios]

Zalewski M., Puchalski W., Frankiewicz P., and Bis B. (1994). Riparian ecotones and fish communities in rivers – intermediate complexity hypothesis. In: Cowx, I.G. (ed.) Rehabilitation of Freshwater Fisheries. Fishing news Books, pp. 152-160. [this paper presents the Intermediate Complexity Hypothesis]

Zalewski M., Welcomme R (2001). Restoration of sustainability of physically degraded fish habitats – The Model of Intermediate Restoration. 279-282. In: M. Zalewski, D. Harper (eds.) International Journal of Ecohydrology and Hydrobiology. Proceedings of the International Workshop "Ecohydrology as a tool for restoration of Physically Degraded Fish Habitats" Warsaw 2001. [this paper presents the Model of Intermediate Restoration]

Zalewski, M., Janauer, G.A.and Jolankai, G. (1997). Ecohydrology. A new paradigm for the sustainable use of aquatic resources. UNESCO IHP Technical Document in Hydrology No. 7.; IHP - V Projects 2.3/2.4, UNESCO Paris, 60 pp.) [this paper presents the Concept of Ecohydrology]

Biographical Sketches

Piet Verdonschot received his PhD from the University of Wageningen, The Netherlands, in 1990.

Malgorzata Lapinska

Education:

Ph.D 1997 Thesis: Space as a limiting factor for fish communities in lowland and upland river systems. University of Lodz, Poland.

Main Research Areas: River ecology, biological assessment, fish ecology.

Participation in grants and projects:

2005-2008: AQUA-TNET, Socrates Thematic Network for Aquaculture, Fisheries and Aquatic Resource Management. Network for Education and Training in the Aquaculture Industry.

2002-2005: SOCRATES/ERASMUS New Curriculum Development (CD) European Union Project: Master of Inland Water Quality Assessment – contract no.: 29369-IC-1-2002-1-SE-ERASMUS-PROGUC-1.

2001-2004: Development, Evaluation and Implementation of a Standardized Fish-based Assessment Method for the Ecological Status of European Rivers (A Contribution to the Water Framework Directive) - contract no.: EVK1-CT-2001-00094. Acronym FAME.

1991-1994 Role of land/inland water ecotones in functioning of riverine ecosystem. Provided by Polish Committee of Scientific Researches.

1991-1994 Restoration ecology of two percid fishes. Provided by Agency for International Development (USA).

Maciej Zalewski, Ph.D.1977, D.Sc.1988, Professor Titular 1993.

Main Research Areas:

Application of Ecohydrology concept for restoration and renaturisation of river systems and reservoirs, on the basis of analysis of processes from the molecular (enzymatic mechanisms compensing shortage of phosphorus) to the catchment scale, with application of GIS techniques.

Professional experience:

Director of International Centre for Ecology, Polish Academy of Sciences

Director of the European Regional Centre for Ecohydrology (ERCE) under the auspices of UNESCO. PAS, UL, in Lodz, Poland (since May 2006)

Head of the Department of Applied Ecology, University of Lodz

Member of Scientific Council of Regional Bureau for Science for Europe ROSTE (UNESCO), Chairman of the Steering Committee of UNESCO IHP Programme "Ecohydrology", Project 2.3/2.4., Editor of International Journal "Ecohydrology & Hydrobiology", Co-ordinator of Polish Net of International Long Term Ecological Research (ILTER), Representative of UNESCO IHP to Scientific Committee on Water Research (ICSU, SCOWAR).